Social Monitoring Report

PUBLIC

Project Number: 50064-001 Semestral Report (January–June 2023) July 2023

Georgia: Batumi Bypass Road Project

Prepared by SMEC International Pty Limited for the Roads Department of the Ministry of Regional Development and Infrastructure of Georgia and the Asian Development Bank (ADB).

This social monitoring report is a document of the borrower. The views expressed herein do not necessarily represent those of ADB's Board of Directors, Management, or Staff, and may be preliminary in nature. Your attention is directed to the "terms of use" section of ADB's website.

In preparing any country program or strategy, financing any project, or by making any designation of or reference to a particular territory or geographic area in this document, ADB does not intend to make any judgments as to the legal or other status of any territory or area.

ABBREVIATIONS

ADB	Asian Development Bank
AIDS	Acquired Immune Deficiency
Syndrome	
AIIB	Asian Infrastructure Investment Bank
AP	Affected Person
AIDS	Acquired Immune Deficiency Syndrome
CR	Compliance Report
CSC	Construction Supervision Consultant
DP	Displaced Person
EMC	External Monitoring Consultant
EWH	East-West Highway
GoG	Government of Georgia
HH	Households
HIV	Human Immunodeficiency Virus
IA	Implementing Agency
IP	Indigenous People
IR	Involuntary Resettlement
LARF	Land Acquisition and Resettlement Framework
LARP	Land Acquisition and Resettlement Plan
LE	Legal Entity
MFF	Multi-tranche Financing Facility
RDMRDI	Roads Department, Ministry of Regional Development Infrastructure
NGOs	Non-Government Organizations
PAM	Project Administration Manual
PCP	Public Communication Policy
PPE	Personal Protection Equipment
SMR	Social Monitoring Report
SPRSS	Summary Poverty Reduction and Social Strategy
SPS	Safeguard Policy Statement, 2009
STI	Sexually Transmitted Illnesses
USD	United States Dollar

GLOSSARY

Compensation: Payment made in cash or kind to the project affected persons/households at replacement cost of the assets acquired for the project, which includes the compensation provided under the Land Code of the Republic of Georgia (GE Rules for Expropriation of Ownership for Necessary Public Need July 23, 1999, Civil Procedural Code of Georgia, November 14, 1997, Public Register (No 820-IIs; December 19, 2008, Recognition of Property Ownership and other subsequent rules that refers stipulated in the Land Acquisition and Resettlement Plan (LARP).

Cut off Dates: These are the dates on which censuses of the project affected persons and their assets to be affected are commenced in a particular area. Assets like houses/ structures and others which are created after the cut-off dates, and the persons or groups claiming to be affected, become in eligible for compensation and assistance.

Displaced Person (DP): Any person who has to involuntarily change his/her place of residence and/or workplace or place of business/livelihood from the current location as result of the project. This may include moving out from his/her land or building.

Encroacher: A person who has extended his property into public land; a person who has trespassed on government land, adjacent to his/her own land or asset, to which he/she is not entitled, and derives his/her livelihood or extended his/her property prior to the cutoff date.

Entitlement: Refers to mitigation measures, which includes cash payments at replacement cost or through replacement land equal in value/ productivity to the plot lost and at location acceptable to APs where feasible as stipulated in the LARP. Entitlements include compensation for structure (permanent and temporary), crops, trees, business, wage, etc., for which compensation is already paid.

Household: A household is a group of persons who commonly live together with common incomes and take their meals from a common kitchen.

Income Restoration: Refer store building the capacity of the project affected household storeestablish income sources at least to restore their living standards to the pre-acquisition levels.

Indigenous Peoples: Indigenous Peoples are those who are identified in particular geographic areas based on these four characteristics: (i) self-identification as members of a distinct indigenous cultural group and recognition of this identity by others; (ii) collective attachment to geographically distinct habitats or ancestral territories in the project area and to the natural resources in these habitats and territories; (iii) customary cultural, economic, social, or political institutions that are separate from those of the dominant society and culture; and (iv) an indigenous language, often different from the official language of the country or region.

Involuntary Resettlement: The unavoidable displacement of people and/or impact on their livelihood, assets, and common property resulting from development projects that create the need for rebuilding their livelihoods, sources of income, and asset bases.

Legal Entity: Legally registered enterprise established by two or several individuals or companies vested with its separate property, rights and liability such as a limited liability partnership (LLP), and joint stock company (JSC).

NGO: Non-Government Organizations (NGO) are private voluntary organizations registered with Georgian Government. There are several NGOs working in Georgia performing activities to relieve suffering, promote the interests of the poor, protect the environment, provide basic social services, or undertake community development, etc.

Participation/Consultation: Defined as a continuous two-way communication process consisting of: 'feed-forward' the information on the project's goals, objectives, scope, and social impact implications to the project beneficiaries, and their 'feed-back' on these issues (and more) to the policy makers and project designers. In addition to seeking feedback on projects specific issues, the participatory planning approach also serves these objectives in all development projects: public relations, information dissemination and conflict resolution.

Physical Cultural Resources: Defined as movable or immovable objects, sites, structures, groups of structures, and natural features and landscapes that have archaeological, paleontological, historical, architectural, religious, aesthetic, or other cultural significance. Physical cultural resources may be located in urban or rural settings, and may be above or below ground, or underwater. Physical cultural resources are important as sources of valuable scientific and historical information, as assets for economic and social development, and as integral parts of a people's cultural identity and practices. Their cultural interest may be at the local, provincial or national level, or within the international community.

Project-Affected Person/Household/Legal Entities: Persons/Households/Legal Entities whose livelihood and living standards are adversely affected by acquisition of lands, houses, and other assets, loss of income sources and the like, due to undertaking of the project.

Rehabilitation: Refers to improving the living standards or at least re-establishing the previous living standards, which may include re-building the income earning capacity, physical relocation, rebuilding the social support and economic networks.

Relocation: Moving the project-affected households/Legal Entities to new locations and providing them with housing, water supply and sanitation facilities, lands, schools, and others social and healthcare infrastructure, depending on locations and scale of relocation.

Replacement Cost: The Asian Development Bank's Safeguard Policy Statement (SPS) 2009 describes "replacement cost" as the valuation method of assets that helps determine the amounts sufficient to replace lost assets and cover transaction costs. In applying this valuation method, depreciation of structures and assets is not taken into account. For losses that cannot easily be valued or compensated for in monetary terms (e.g., access to public services, customers, and suppliers; or to fishing, grazing, or forest areas), attempt should be made to establish access to equivalent and culturally acceptable resources and earning opportunities. Where domestic law does not meet the standard of compensation at full replacement cost, compensation under domestic law is supplemented by additional measures necessary to meet the replacement cost standard.

Land Acquisition and Resettlement Plan (LARP): A time-bound action plan with a budget, setting out resettlement policy, strategy, objectives, options, entitlements, actions, approvals, responsibilities, monitoring, and evaluation.

Severely Affected Households: As per SPS 2009, households/ entities losing more than 10% of his/her income/productive assets are called severely affected.

Squatter: Household or person occupying public lands without legal arrangements with the Government of Georgia or any of its concerned agencies is a squatter to the lands.

Stakeholder: Refers to recognizable persons, and formal and informal groups who have direct and indirect stakes in the project, such as affected persons/households, shop owners, traders in roadside markets, squatters, community-based and civil society organizations.

State Land: State lands are public lands those are not recorded in the name of any private citizen/entity of the country. Local and Regional Governments of respective region is the custodian of all state lands within their jurisdiction.

Vulnerable Household: Households with an average per capita income below poverty line are considered vulnerable and are entitled to get the vulnerability allowance. It includes very poor, women-headed household, old aged and handicapped.

CONTENTS

1	INT	RODUCTION	10
1	1.1	Objective of the Report	10
1	.2	Background Information	10
1	.3	Objective and Coverage of the Monitoring	12
1	.4	Methodology Followed under Monitoring Program	12
1	.5	Social Safeguard/Resettlement Categorization	12
2	OVI	ERVIEWS OF THE LARPS AND ASSOCIATED IMPACTS	13
2	2.1	LARPs and Allied Documents Preparation	13
2	2.2	Conditions for Project Implementation	13
2	2.3	Summary Impact of LARPs	13
2	2.4	Project Policy, Entitlement Matrix, and Institutional Arrangements	15
2	2.5	Consultation Participation and Grievance Redress Mechanism	15
2	2.6	Cost and Financing	16
2	2.7	Monitoring	16
3	LAF	RP IMPLEMENTATION	17
3	3.1	General	17
3	8.2	LARPs Implementation Status up to the Reporting period	18
3	3.3	Land Acquisition Issues Raised during Construction Activities	19
4	GR	EVANCE REDRESS MECHANISM AND GRIEVANCE REDRESS STATUS	23
4	l.1	Formation of Grievance Redress Committee	23
	I.2 Grieva	Grievances Received and Redressed up to Reporting Period at Level 1 (GRC ance Redress Committee)	
5	OTH	HER SOCIAL SAFEGUARDS COMPLIANCE ISSUES	36
5	5.1	Maintaining Core Labor Standard	36
5	5.2	Child Labor in the Project Activities	36
5	5.3	Forced or Compulsory Labor	36
5	5.4	Discrimination in Respect to Employment	36
5	5.5	Health and Safety and HIV/AIDS Awareness Program	36
5	5.6	Public Consultation and Information Awareness Activities during the reporting period	36
5	5.7	Status of Recruitment/Mobilization of Safeguard Team	37

	5.8	Pro	ject Social Safeguard Performance	37
:	5.9	Cor	npliance with Safeguard Covenants of Loan Agreement	37
6	CO	NCL	USIONS AND NEXT STEPS	37
7	BAI	KUR	TSIKHE-TSNORI ROAD	39
	7.1	Intr	oduction	39
	7.2	Ove	erview of the LARP and Associated Impacts	39
	7.3	LAF	RP Implementation	41
	7.4	Grie	evance Redress Mechanism and Grievance Redress Status	43
	7.5	ไรรเ	ues Identified during Construction at Project Area	43
	7.6	Oth	er Social Safeguards Compliance Issues	45
	7.6.	1	Maintaining Core Labor Standard.	45
	7.6.	2	Child Labor in the Project Activities	45
	7.6.	3	Forced or Compulsory Labor	46
	7.6.	4	Discrimination in Respect to Employment	46
	7.6.	5	Health and Safety and HIV/AIDS Awareness Program	46
	7.7	Pub	blic Consultation and Information Awareness Activities during the reporting perio	od46
	7.8	Foc	cus Group Discussions conducted by the External Monitoring consultant	47
	7.9	Sta	tus of Recruitment/Mobilization of Safeguard Team	48
	7.10	Cor	nclusions and Next Steps	48
8	PO	TI BI	RIDGE AND ACCESS ROADS	49
ł	8.1	Intr	oduction	49
	8.2	Ove	erview of the LARP and Associated Impacts	49
1	8.3	LAF	RP Implementation	51
1	8.4	Grie	evance Redress Mechanism and Grievance Redress Status	51
1	8.5	Oth	er Social Safeguards Compliance Issues	52
	8.5.	1	Maintaining Core Labor Standard.	52
	8.5.	2	Child Labor in the Project Activities	52
	8.5.	3	Forced or Compulsory Labor	52
	8.5.	4	Discrimination in Respect to Employment	52
	8.5.	5	Health and Safety and HIV/AIDS Awareness Program	52

8.6	Public Consultation and Information Awareness Activities during the reporting pe	eriod53
9 Co	nclusions and Next Steps	53
	1 – Status of Resettlement and Social Safeguard Issues Related to Loan ants as of 30 June 2023	54
ANNEX	2 – AIDS, Hepatitis & Covid-19 Training (Batumi Bypass Road Project)	59
ANNEX	3 – Public Consultations and Meetings (BB Project)	60
ANNEX	4 – Photos of the Meeting (BT Project)	61
ANNEX	5 – Drawing by the New Design of Poti Bridge and Access Roads	62

LIST OF TABLES

Table 2-1 Summary of Batumi Bypass Road Project's LAR Impacts
Table 3-1 Compliance Reports 17
Table 3-2 - Implementation Status of LARPs 1 and 2 for Batumi Bypass Road Project19
Table 4-1 – Summary of the Grievances by Category with Status of Resolution Received up toReporting Period at Level 1 (GRCE)24
Table 4-2 – Summary of the grievances by category with status of Resolution received during theReporting Period (01.01.23 – 30.06.23) at Level 1 (GRCE)
Table 4-3 – Summary of the Grievances by Category with Status of Resolution Received up toReporting Period at Level 2 (GRCN)25
Table 4-4 – Summary of the Grievances by Category with Status of Resolution Received fromJanuary 2023 to June 2023 at Level 2 (GRCN)26
Table 4-5 – Summary of Pending Social Issues Raised by the Local Residents

LIST OF FIGURES

Figure 1-1. Batumi Bypass Road Project Location Map	11
Figure 7-1. Project Location Map	39
Figure 8-1 Project Location Map	49

^{11th} Semi-Annual Social Monitoring Report: (January-June 2023): Batumi Bypass Road Project: MR Doc.

1 INTRODUCTION

1.1 Objective of the Report

1. This eleventh (11th) semi-annual Social Safeguards Monitoring Report (SSMR) for Batumi Bypass Road Project in Georgia covers the period from January - June 2023. The objective of the report is to provide an overview of the progress made in the implementation of the land acquisition and resettlement (LAR) tasks in the first half of 2023. It provides information on social safeguards activities related to the preparation and implementation of the LAR plans (LARPs) as well as safeguards issues raised during construction period and social impact mitigation measures. It describes the project's performance in dealing with community consultation and stakeholders' participation, impacted assets registration/records and compensation processes, and grievances received and redressed. Lessons learned and the recommendations for the implementation of safeguards component of the project in the next stage of the program are summarized at the end of the report.

1.2 Background Information

2. Georgia, due to its geographic location, provides the shortest transit link between Central Asia and Europe. Transport plays a pivotal role in supporting the national economy, and development of the transport infrastructure is vital to increasing economy of the region through reduced transport costs and increased transit revenue. The coastal road on the Black Sea links Turkey to the south with the ports of Batumi and Poti, and onwards to Tbilisi, the Georgian capital in the east of the country. Because of heavy traffic on this road, there has been a significant increase in traffic congestion and accidents, particularly in Batumi and Kobuleti during the tourist season.

Batumi Bypass Road once was included in tranche 2 under Multi-tranche Financing 3. Facility (MFF) projects in 2009 as parts of the entire East West Highways (EWH), with financing from ADB. For this purpose, a LARP was prepared during feasibility stage in 2009 by the Roads Department under the Ministry of Regional Development Infrastructure in Georgia (RDMRDI). The objectives of the LARP preparation for the bypass road construction were to assess project impacts and to plan for required compensation and rehabilitation measures of the project Affected People (APs), Later in 2011, the idea of this bypass road construction was dropped due to some cost considerations. However, again in 2015, the borrower sought to upgrade the entire EWH, and ADB agreed to finance the project upon the request of the client. Finally, with ADB agreement, RDMRDI started preparation and updating of the required documents. This was followed by implementation of LARP by RDMRDI since August 2016. The Construction Supervision Consultant (CSC) SMEC International Pty Ltd was mobilized on 11 September 2017 and started their activities with the design review. The physical construction works started in March 2018 after signing contract on 29 August 2017 between RD and the contractor (Joint Venture POLAT YOL & MAPA).

4. The project road is designed to bypass the city of Batumi to the east (please see Figure 1-1. Batumi Bypass Road Project Location Map) and, because of the topography and urban landscape that it traverses, it includes five tunnels and nineteen bridges. The road was originally designed by the South Korean engineering firm, Sambo, in 2010. The construction of the road is currently under implementation as a single civil works contract and funded by ADB (Loan No. 3520-GEO) and AIIB (Loan No. 8328-GEO).

5. In September 2019, the project scope was expanded, and two additional construction subprojects were added, namely (i) Bakurtsikhe–Tsnori road; and (ii) Poti Bridge and approach roads. RD prepared LARPs for these two subprojects in accordance with ADB's SPS 2009, which

were disclosed on the ADB website in June and August 2019. The LARP implementation progress of these two subprojects as of 30 June 2023 is included in Chapters 7 and 8 of this SSMR.

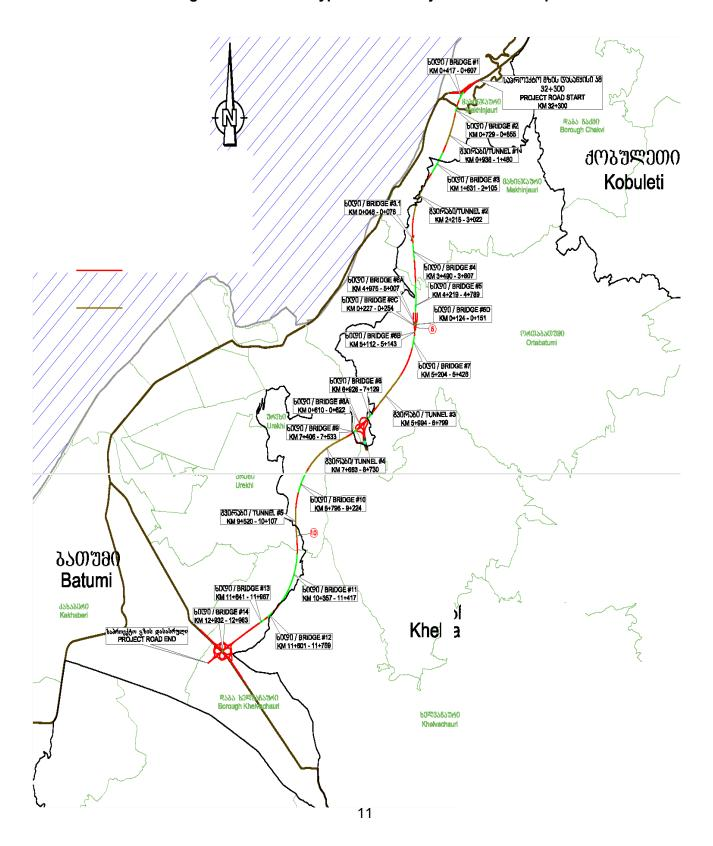


Figure 1-1. Batumi Bypass Road Project Location Map

1.3 Objective and Coverage of the Monitoring

6. The major objective of this SSMR is to analyze the implementation status of the LARPs and other associated social safeguards issues including handing over the road's Right of Way (ROW) to start construction of the bypass road.

- 7. The ultimate objectives of the monitoring report are to:
 - a. Verify status of resettlement implementation for the project that complies with the approved LARPs.
 - b. Verify status of up-to-date compensation payment to Aps.
 - c. Verify implication of grievance redress mechanism to solve Aps' grievances and status of grievances received from the Aps/local people so far.
 - d. Assess satisfaction of Aps with the process and amount of their compensation; and
 - e. Other social safeguards issues such as wage laborers, labor issues, HIV/AIDS, grievances/complaints received during construction/resolved, etc.

1.4 Methodology Followed under Monitoring Program

8. To prepare the monitoring report, information and data from project documents including LARPs, LARP addendums, Compliance Reports (CRs), monthly and quarterly reports, etc., have been reviewed, complied and analyzed. In addition, consultations/meetings with the Aps and other project stakeholders of through regular site visits have also been conducted with assistance of the CSC, Contractors, External Monitoring Consultant (EMC), RD, and Project Implementation Unit (PIU) of MRDI. The findings from the previously mentioned consultations/meetings have been incorporated in this semi-annual SSMR in the paragraph 5.6.

1.5 Social Safeguard/Resettlement Categorization

9. Prior to civil works implementation, the projects selected for construction or development were screened and classified using ADB's classification system as follows:

- Category A: Projects proposed for construction or development that cause significant involuntary resettlement impacts with a physical displacement of 200 or more persons from their residences, or 200 or more persons losing 10% or more of their productive or income generating assets, or 200 or more persons experiencing a combination of both.
- Category B: Any proposed subproject that includes involuntary resettlement impacts but are not deemed significant considering loss of shelter/houses or productive or income generating assets.
- > Category C: Any proposed subproject that has no involuntary resettlement impact.

10. As per ADB SPS 2009, Batumi Bypass Road project falls under Category A, considering the significance involuntary resettlement impacts. The project has no impact over indigenous people or the communities. With regards to the two additional subprojects, the Bakurtsikhe–Tsnori road subproject is classified as A for involuntary resettlement, while Poti Bridge is classified as B (see chapters 7 and 8 of this SSMR for further details). Both subprojects are also classified as category C for indigenous peoples.

2 OVERVIEWS OF THE LARPS AND ASSOCIATED IMPACTS

2.1 LARPs and Allied Documents Preparation

11. The LARP prepared by MRDI during feasibility stage was further updated and finalized in 2016 based on the feasibility study. Two implementation-ready LARPs were prepared dividing the total 13.7 Km long bypass road into two sections:

LARP-1 for Section 1 covering km0+000 – km7+000, and

LARP-2 for Section 2 covering km7+000- km13+700.

12. The updated LARPs were approved by ADB in mid-2016 and are currently under implementation since August and December 2016. During project implementation in 2016-2017, some additional cases emerged requiring resettlement. Thus, in 2017, an addendum to the LARPs was prepared to take into consideration the changes in impacts and inventory of losses not envisaged during LARP preparation, and additional surveys and assessments were conducted for this purpose.¹ This has been followed by preparation of LARP compliance monitoring reports (CRs) by an External Monitoring Consultant (EMC) deployed by the RD MRDI. Till the reporting period, EMC prepared seven (7) CRs. (see details in section 3.1)

13. The main objective of the EMC is to verify whether LAR activities and the compensation program have been implemented in compliance with the provisions of the LARP, Georgian laws, and ADB policy. Approval by ADB of the CRs is a pre-condition for the commencement of civil works in the road section covered by such CR. Accordingly, as of June 2023, EMC has prepared seven (7) CRs reflecting the results of monitoring and evaluation of the implementation of LAR activities of the Batumi bypass road project in accordance and compliance with the LARPs and its Addendum. The seventh (7th) CR is still under review. (See the details in section 3.1). Moreover, at the end of 2021, the LARPs were fully implemented.

2.2 Conditions for Project Implementation

14. Based on ADB policy/practice, the approval of project implementation is based on the following LAR-related conditions:

- (i) **Signing of Contract Award:** Civil works contract will be awarded after approval of final LARP.
- (ii) **Notice to Proceed to Contractors:** Conditional to full implementation of Batumi bypass LARP (legalization of legalizable owners and full delivery of compensation and rehabilitation allowances) on the specific section, verified by a compliance report submitted by the EMC.

2.3 Summary Impact of LARPs

15. A summary of the LAR impacts based on the approved LARPs, and LARPs' Addendum is presented in Table 2-1 below.

¹ https://www.adb.org/sites/default/files/project-documents/50064/50064-001-rp-en.pdf

Ν	IMPACT CATEGORY	SECTION 1 (7KM)	SECTION 2 (6.7KM)	ADDENDUM	TOTAL
1	Total affected households	574	1143	20	789
2	Land acquired (in sqm)	249,889	384,044	56,495	690,428
3	Agricultural (in sqm)	217	524	14,588	292,745
4	Residential (in sqm)	163	409	18,823	332,123
5	Commercial (in sqm)	170	295	23.084	123,398
6	Household to be physically displaced	69	300	9	378
7	Severely Affected HH	193	369	21	583
8	Vulnerable HHs	92	184	5	281

 Table 2-1 Summary of Batumi Bypass Road Project's LAR Impacts

2.4 Project Policy, Entitlement Matrix, and Institutional Arrangements

16. The legal and policy framework of the project on land acquisition and resettlement has been adopted to assist the APs and/or households for their lost land and assets, income, and livelihood resources. Expropriation of land through eminent domain will not be applied unless approach for acquisition through negotiated settlement fails. Compensation eligibility is limited by a cut-off date (the time of survey and measurement of the affected properties, valuation, socioeconomic study, etc.). As mentioned in the LARPs, the cut-off date set for this project was 25 April 2016 and this date was clearly communicated to the public and to the APs during public meetings. APs entitled for compensation or at least rehabilitation assistance under the Project are (i) all land users (traditionally using agricultural land) and registered landowners and tenants losing land irrespective of their title, (ii) tenants and sharecroppers irrespective of formal registration, (iii) owners of buildings, crops, plants, or other objects attached to the land; and (iv) persons losing business, income, and salaries.

17. **Implementation Arrangements.** ADB is the funding agency and RDMRDI is the Implementing Agency (IA) of the Project. RDMRDI has the lead responsibility for road construction, as well as implementation of the LARPs through the Resettlement Unit (RU) under the Resettlement and Environmental Protection Division, RDMRDI. A Land Acquisition and Resettlement Commission (LARC) assists RU in all LAR activities. In addition, LAR team at the rayon level, including local self-government bodies, also assists RU. In addition, a number of other government departments play an instrumental role in the implementation of Batumi bypass LARP. The National Agency of Public Registry (NAPR) within the Ministry of Justice assists the Project through registration of land ownership and its transfer through acquisition agreement from landowners to the RDMRDI. The local government at Rayon and village level is also involved. Other government bodies involved include Ministry of Economy and Sustainable Development (MOESD), Ministry of Economy and Finances of Adjara Autonomous Republic, Road Department of Adjara, local governments of municipalities, and specialists of territorial organs.

2.5 Consultation Participation and Grievance Redress Mechanism

18. A Grievance Redress Mechanism (GRM) has already been established from the period of Census starting date and is available locally to allow APs to appeal any disagreeable decision, practice or activity arising from any project preparation and implementation activity. Grievance Redress Committees (GRCs) at local level have been established involving the local government officials, representative of APs, representatives of local NGOs and consultant. APs were fully informed, through consultation meetings and representatives of territorial organs of local government, on their rights and on the procedures for addressing complaints whether verbally or in written during consultation, survey, and time of compensation, as well as throughout project implementation. Care is being taken to prevent grievances rather than going through a redress process.

19. Consultation with likely APs in the project-affected areas was conducted during the feasibility study of the Project. At the preparation of Batumi bypass LARP in detailed design stage, all likely APs (available on site) were consulted through community level meetings and through individual contact at the time of census, socioeconomic survey, and detailed measurement survey. Consultations continued throughout the remaining implementation period. During the reporting period, the Engineer conducted 5 consultations with the Aps by the project. The consultations were held one to one mostly between the residents and the representatives of the Engineer and the Contractor.

2.6 Cost and Financing

20. The cost estimate under the LARPs and Addendum includes eligible compensation, resettlement allowances and support cost for implementation of corresponding LAR tasks. The support cost, which includes administrative expense, is part of the overall project cost. Contingency provisions (10% of the total cost) have also been included to take into account variations from this estimate at the negotiation for contract agreement level. In case of any overrun-in cost, RDMRDI will provide additional funds as needed in a timely manner. RDMRDI through the approval of Ministry of Finance is responsible for allocating the LAR budget in advance as part of their overall annual budget planning. Items of LAR cost estimate under the LARPs and Addendum are as follows:

- (i) Compensation for agricultural, pasture, and commercial land at replacement value
- (ii) Compensation for structures and buildings at their replacement cost
- (iii) Compensation for business/employment loss
- (iv) Compensation for crops and trees
- (v) Assistance for severely affected AHs
- (vi) Assistance for vulnerable groups for their livelihood restoration
- (vii) Cost for implementation of LARP.

2.7 Monitoring

21. The main objective of implementation of the LARPs for Batumi Bypass Road is to improve or at least restore the social and livelihood resources of the APs at their pre-project level. The process of implementation should ensure that this objective is achieved over a reasonable time with allocated resources. Therefore, monitoring of the process of updating Batumi Bypass Road LARPs, its implementation and delivery of institutional and financial assistance to the APs is an integral part of the overall functioning and management of the Project. RU of RDMRDI is responsible for ensuring the timely execution of the LARPs measured against monitoring and evaluation (M&E) indicators (process, delivery, and impact indicators) of LAR tasks. The purpose of the M&E is to provide feedback to all stakeholders on progress made in view of a timely and comprehensive implementation of the LARP and to identify problems as early as possible to facilitate timely adjustment of implementation arrangements. The objectives are to: (i) ensure that the standards of living of APs are restored or improved; (ii) ascertain whether activities are in progress as per schedule and the timelines are being met; (iii) assess whether the compensation, rehabilitation measures are sufficient; (iv) identify problems or potential issues; and (v) identify methods to rapidly mitigate problems.

3 LARP IMPLEMENTATION

3.1 General

22. Having approval of both the LARPs by ADB, actual implementation of LARPs started in December 2016. RDMDRDI had to prepare an addendum (September 2017) due to emergence of some additional impacts not envisaged during LARP preparation. The major reasons of this addendum preparation were:

- During the survey/inventory of assets, some owners/APs of the affected properties did not allow the survey team to record their inventory. After careful discussions/negotiations during LARP implementations, they were convinced, and this resulted in additional resettlement needs;²
- Some owners of residential apartments were close to the alignment and they complained to RD. In certain cases (when distances are 50 m or less³), the claims resulted in additional resettlement cases.
- Some APs failed to submit required documentary evidence for inclusion in the LARP during the preparation of the document. Later, during the implementation, some of them collected and produced the required documentary evidence, and some of them even managed to legalize their loft spaces on the attic, which required additional survey.
- One family cemetery necessitated to relocate and required new assessment.

23. After completion of compensation payment by RDMRDI and, as of 30 June 2023 (end of this reporting period), EMC has prepared seven CRs (Table 3.1). After ADB's approval of the CRs, the road sections were handed over to the Contractor for construction.

CR1	LARP Section 2	km 6+700 to km 12+830	April 2018		
CR2	LARP section 1	Km 1+750 to km 2+250	May 2018		
CR3	LARP section 1	Km 0+000 to km 0+700 and km 2+250 to km 6+700	July 2018		
CR4	LARP section 2	km12+830 to km 13+340	August 2019		
CR5	LARP section 1	km 0+850 to km 1+750	December 2018		
CR6	LARP section 1	km 0+750 to km 0+850	March 2021		
CR7	The CR7 for LARP sections 1 and 2 is under review of ADB. ⁴				

Table 3-1 Compliance Reports

² Owners of 10 land plots did not allow the surveyors to enter. Hence, allowances for this not measured /surveyed land plots were not evaluated in original LARPs but were included in the addendum.

³ Per city planning standards CHuΠ 2.07.01-89, II-12-77Article 6.19, the distance from the edge of the main carriageway of the trunk road to the line regulating the residential development should be taken at least 50 m, whereas in case of the application of noise protection devices that ensure the requirements of CHuΠ II-12-77, at least 25 meters.

For the given moment, the implementation of original LARPs and LARP Addendum No 1 has been completed. However, since the construction process is still ongoing this CR 7 serves as the intermediate CR report for the additional impact on BB Road Project.

24. The physical construction activities of the bypass road started in March 2018 after signing contract between RD and the contractor (Joint Venture POLAT YOL & MPA) on 29 August 2017 with subsequent approvals of all the CRs in due course by ADB and RDMRDI. On the other hand, the CSC (SMEC International Pty Ltd was mobilized on 11 September 2017 and started their activities with the design review. Subsequently, CSC mobilized their two Social and Resettlement Specialists (National and international) respectively in March and mid-October 2018. The responsibility of the CSC Social Specialists is to monitor the LARP and other social safeguards issues covering the total project implementation period on behalf of the RDMRDI and to produce monitoring reports periodically for the RDMRDI to submit to ADB in addition to monthly and quarterly reports, as well.

3.2 LARPs Implementation Status up to the Reporting period

25. Implementation status of the LARPs for the previously mentioned completed sections under LARPs 1 and 2 has been assessed under the current report prepared by the CSC for RDMRDI. This SSMR has been prepared reflecting the overall implementation status of LARPs under Batumi Bypass Road Project.

26. It is important to note that, at this stage of project implementation, RDMRDI made compensation payment to the APs for their lost properties only for the sections cleared to make encumbrance free for handing over to start construction activities by the contractor. To comply with ADB policy, EMC also conducted compliance monitoring exercises with required report preparation, which were subsequently approved by ADB for those sections (see Table 3.1).

27. Currently, the land acquisition and resettlement in the project is fully completed at 100%. and the Contractor has access to the following sections of the construction site:

- ✓ April 2018 km 6+700 to km 12+830
- ✓ May 2018 Km 1+750 to km 2+250
- ✓ July 2018 Km 0+000 to km 0+700 and km 2+250 to km 6+700
- ✓ August 2019 km12+830 to km 13+340
- ✓ December 2018 km 0+850 to km 1+750
- ✓ March 2021 km 0+750 to km 0+850

28. Table 3-2 below shows the LARP implementation status of the handed over sections (without the addendum). As it is visible, there are some differences between the impacts planned under LARPs versus actual implementation. The major causes of such changes were due to errors in cadastral measurements, which required additional survey on some significant numbers of APs and their properties. The previously mentioned surveys and investigations resulted in some changes, which are reflected in the CRs in detail.

Project	Section 1 - km0+000 – km7+000		Section 2 – km 7+000-km 13+370		Implementation
Impacts	As per approved LARP only	Actual Implemen tation	As per approved LARP only	Actual Implementation	Status
No. of affected Plots	574	341	1143	897	Implementation completed
Affected land Area in sqm.	249,889	229,127	384,044	379,066	Implementation completed
No. of affected HHs	217	185	524	448	Implementation completed
No. of affected HHs with structures	163	161	409	407	Implementation completed
Crops and perennials	170	157	295	264	Implementation completed
HHs to relocate	69	66	300	298	Implementation completed
HHs Severely impacted	193	180	369	129	Implementation completed
Vulnerable HHs impacted	92	11	184	79	Implementation completed

3.3 Land Acquisition Issues Raised during Construction Activities

29. During implementation of the works, several claims were received from residents concerning the adverse impacts of construction activities. Therefore, considering the actual site situation, and the requirements of EIA, LARP and ADB policy, in total 12 houses were added to the LARP.

30. It is stated in the LARP (Chapter 1.2, para 21) that "the ROW, including an allowance for buffer zone per government regulation (for houses and land plots) extends 25m, measured from the edge of carriageway to the adjoining property boundary." Moreover, clause 476 of EIA requires that houses within 25 m distance from the road edge should be acquired (included in LARP). The CR7 for the additional impacts on the BB Road Project also includes the houses within the 25m distance from the road edge. The mentioned issue was discussed during the visits of ADB mission and, as per their and the Employer's instruction, the Engineer updated the list of the structures located in the distance of 25m from the road edge and submitted to the Employer for further actions. The detailed inventory of the houses located within 25m from the road edge was done following the maps included in Environmental Impact Assessment (EIA) report (in total 26 houses).

31. Furthermore, additional land acquisition was required for relocation works of high voltage electric lines, construction of tunnel shafts and piling system at the entrance portal of tunnel No.2. Inventory of the impacts was done following the detailed design documents, which were provided by the Contractor and approved by the Engineer and the Employer.

32. During the project implementation, several cases have been identified where the negative impact caused by construction activities could not have been mitigated by other measures but temporary resettlement of impacted HHs. In total, there are twenty-two (22) cases of temporary relocation out of which 14 structures were acquired by RD as the follow up of the temporary relocation, after the construction works 7 families have been returned to their residential houses and only one case is still ongoing (see Table 3-4).

33. Reporting of implemented activities: For the impact assessment of all additionally identified impacts described above, an independent professional appraiser was engaged. Compensation was calculated by current market rates following the steps described in Chapter 2.2 of the LARP. No Corrective Action Plan (CAP) and/or LARP addendum was prepared for these cases prior to the acquisition process. However, given that all the above-described cases already have been acquired those are documented in detail in the CR7. CR7 is prepared by the EMC in July 2022 to confirm the compliance with LARP and SPS provisions. The CR for the above-mentioned cases is under review of ADB. The service of the EMC has been extended until December 2023.

List of the Houses Included in the LARP	Number of Structures
Adverse impacts of construction activities	12
List of the structures affected by exceeding anticipated noise level located within the distance of 25 m from the road edge	26
Status of land acquisition for relocation high voltage electric lines, tunnel shafts	6
Construction of Tunnel shafts	3
Pile system at the Entrance (km2+250 – km2+310) of Tunnel No.2	3
Temporary Resettlement Cases, identified through the Project Implementation	14

Table 3-3 Additionally Identified Impacts

^{11th} Semi-Annual Social Monitoring Report: (January-June 2023): Batumi Bypass Road Project: MR Doc.

NO	DURATION OF AGREEMENT	LOCATION	CATEGORY OF IMPACT	STATUS	RELOCATED BY	FOLLOW UP
1	01.09.2020 – on-going	Bridge No. 7	Safety issues. When going to school the children should cross the construction site.	On-going	Contractor	The construction works at the mentioned territory are still on going. Thus, for the safety of the family, they are still temporary relocated.

 Table 3-4 – Temporary Resettlement Ongoing Cases

34. For construction of the road, bridge and diversion roads and establishment of campsites, the project may require some lands outside ROW. LARPs do not cover diversion roads, campsites, and quarries. According to the LARP, compensation would be paid as per policy of the LARP for the temporary impacts if found during construction.

35. Currently, the Contractor has hired 22,606 sq. m. territory with three (3) buildings from Techno service, Ltd for establishment of the Campsite and 70,035 sq. m. from the Ministry of Finance and Economics of the Republic Adjara for installation of plants.

36. Furthermore, the Contractor entered rental agreements with local residents for various purposes. Most of the agreements were effective for 12-month period, while remaining were one-time agreements, without any indication of the period of land use. In total 10 Agreements have been concluded between the Contractor and the Citizens. During the reporting period, all of them are completed.

4 GRIEVANCE REDRESS MECHANISM AND GRIEVANCE REDRESS STATUS

4.1 Formation of Grievance Redress Committee

37. A GRM for the project was established as per the LARP and is currently operational to allow the Aps to appeal any disagreeable decision, practice or activity arising from land or other assets compensation, or any other aspect of project implementation. APs' have been fully informed of their rights and of the procedures for addressing complaints, whether verbally or in writing, during consultation, surveys, etc. and they were also informed about the time of payment of the compensation: verbally during consultations, via bank messages, via project managers and etc.

38. A Grievance Redress Committee (GRC) under the GRM was also established at the community level (village/community authority) to resolve complaints and grievances through community participation. The Local GRC was established on 14 June 2016 to receive both written and verbal grievances. The GRC has been formed with representatives from RDMRDI, local authorities (Gamgeoba), APs, women Aps, and appropriate local NGOs to allow voices of the affected communities to be heard and ensure a participatory decision-making process. GRC decisions will be on a majority basis and will be publicized among the local communities. If the complainants are not satisfied with the GRC decisions, they can always file their cases in court.

39. GRCs were formed with an office order from the MRDI, comprising the following persons/officials:

Representatives of local authorities (Gamgeoba):

- 1. Merab Mikeladze village Makhinjauri
- 2. Vazha Tsitsandze village Gantiadi
- 3. Avtandil Tarieladze village Kapreshumi
- 4. Irakli Turmanidze village Salibauri
- 5. Beglar Abashidze village Peria
- 6. Shalva Zakaradze village Makhvilauri

Representatives of Roads Department of Adjara:

- 1. Merab Gvarishvili Roads Department of Adjara (GRC Secretary)
- 2. Giorgi Gvaramadze Head of Resettlement Unit RDMRDI

Representatives of Local NGOs

- 1. Georgian National Academy of Science, Land Resource Management Commission
- 2. Institute of development of regional and local government (NGO)

Representatives of Local Community

- 1. Guram Iremadze Village Sameba
- 2. Elguja Guguladze Village Peria
- 3. Nugzar Dumbadze Khelvachauri rayon
- 4. Pezli Tsulukidze Khelvachauri rayon

4.2 Grievances Received and Redressed up to Reporting Period at Level 1 (GRCE-Grievance Redress Committee)

40. A total of 215 persons have submitted grievances across 11 categories to the GRC. Out of these, 163 grievances have been resolved as of 30 June 2023. Most people (85) applied for damage to their assets caused by construction activities, out of which 53 have been closed. 42 APs requested inclusion of their residential structures or land plots in the acquisition list, out of which 38 cases are closed. 28 APs expressed dissatisfaction due disturbance by noise/vibration and dust, out of which 15 cases closed. Open cases are indicated below in table 4-1.

41. Cases from Tunnel blasting zones will be finalized upon completion tunnel construction activities till the end of the project.

Number of Complaints by Category:	Closed	Tech.hold	Open	Total	%
Damage to Infrastructure / Assets	53	27	5	85	39,53%
Crop Compensation	7	0	0	7	3,26%
Other	16	1	0	17	7,91%
Inclusion in LARP	38	4	0	42	19,53%
Disturbance: Noise / Vibration / Dust	15	13	0	28	13,02%
Restriction or loss of access	11	1	0	12	5,58%
Recruitment / Employment	1	0	0	1	0,47%
Loss of business	1	0	0	1	0,47%
Compensation Rate	12	1	0	13	6,05%
Registration / Ownership Status	7	0	0	7	3,26%
HSE Concerns	0	0	0	0	0,00%
Road Upgrading	2	0	0	2	0,93%
Total	163	47	5	215	100%

Table 4-1 – Summary of the Grievances by Category with Status of Resolution Received up to Reporting Period at Level 1 (GRCE)

Table 4-2 – Summary of the grievances by category with status of Resolution received during the Reporting Period (01.01.23 – 30.06.23) at Level 1 (GRCE)

Number of Complaints by Category:	Closed	Tech.hold	Open	Total	%
Damage to Infrastructure / Assets	1	0	4	5	100,00%
Crop Compensation	0	0	0	0	0,00%
Other	0	0	0	0	0,00%
Inclusion in LARP	0	0	0	0	0,00%

Number of Complaints by Category:	Closed	Tech.hold	Open	Total	%
Disturbance: Noise / Vibration / Dust	0	0	0	0	0,00%
Restriction or loss of access	0	0	0	0	0,00%
Recruitment / Employment	0	0	0	0	0,00%
Loss of business	0	0	0	0	0,00%
Compensation Rate	0	0	0	0	0,00%
Registration / Ownership Status	0	0	0	0	0,00%
HSE Concerns	0	0	0	0	0,00%
Road Upgrading	0	0	0	0	0,00%
Total	1	0	4	5	100%

^{11th} Semi-Annual Social Monitoring Report: (January-June 2023): Batumi Bypass Road Project: MR Doc.

42. Grievances Received and Redressed up to Reporting Period at Level 2 (GRCN-Grievance Redress Commission) 90 persons total have submitted grievances. Across 10 categories to the GRC. Out of these, 79 grievances have been resolved by 30 June 2023, 4 are open and 7 have been put on "Tech. hold". Most people (35) applied for inclusion in the acquisition list, out of which 31 have been closed. 23 APs expressed dissatisfaction due to damage to infrastructure and assets during construction activities, out of which 19 cases have been closed and 2 are put on "Tech. hold" due to ongoing construction monitoring.

Table 4-3 – Summary of the Grievances by Category with Status of Resolution Received
up to Reporting Period at Level 2 (GRCN)

Number of Complaints by Category on BBRP (Batumi)	Closed	Tech.hold	Open	Total	%
Damage to Infrastructure / Assets	19	2	2	23	25,56%
Crop Compensation	3	0	0	3	3,33%
Other	1	0	0	1	1,11%
Inclusion in LARP	31	3	1	35	38,89%
Disturbance: Noise / Vibration / Dust	2	1	0	3	3,33%
Restriction or loss of access	3	0	0	3	3,33%
Recruitment / Employment	0	0	0	0	0,00%
Loss of business	2	0	0	2	2,22%
Compensation Rate	8	0	0	8	8,89%
Registration / Ownership Status	3	0	0	3	3,33%
HSE Concerns	7	1	1	9	10,00%
Road Upgrading	0	0	0	0	0,00%
Total	79	7	4	90	100,00%

43. During the reporting period January - June **2023**, **4** grievances have been received at level 2.

44. Table 4-4 – Summary of the Grievances by Category with Status of Resolution Received from January 2023 to June 2023 at Level 2 (GRCN)

Number of Complaints by Category on BBRP (Batumi)	Closed	Tech.hold	Open	Total	%
Damage to Infrastructure / Assets	0	0	2	2	40,00%
Crop Compensation	0	0	0	0	0,00%
Other	0	0	0	0	0,00%
Inclusion in LARP	0	0	1	1	20,00%
Disturbance: Noise / Vibration / Dust	0	0	0	0	0,00%
Restriction or loss of access	0	0	0	0	0,00%
Recruitment / Employment	0	0	0	0	0,00%
Loss of business	0	0	0	0	0,00%
Compensation Rate	0	0	0	0	0,00%
Registration / Ownership Status	0	0	0	0	0,00%
HSE Concerns	1	0	1	2	40,00%
Road Upgrading	0	0	0	0	0,00%
Total	1	0	4	5	100,00%

45. During ongoing road construction, the local residents reported some issues and concerns related to damage/threats to their houses, tree cutting, using land beyond acquisition border, excess noise and vibration, dust pollution, etc. These issues were verified with necessary discussions with the concerned house/plot owners. For concerns/issues that were found true, the contractor has been advised to take the necessary mitigation measures for proper solution of such problems with negotiation with the concerned parties and paying compensation, as necessary. If not under the Jurisdiction of Contractor, those cases are referred to RD for timely and proper mitigation.

a) Cases that occurred during the reporting period

46. In January 2023, on km 2+160, the Citizen claimed that the Contractor has damaged his land plot during the construction works. According to the Citizen, the Contractor used the land plot based on the verbal promises. Though, the verbal agreement was not implemented, and the land plot has not been restored to its original condition. Moreover, electric poles were placed on the land plot without the Citizen's consent. In February 2023, the statement has been forwarded to the Contractor. In April 2023, the Contractor claimed it was impossible to fill the land plot and return its first condition. In May 2023, the acquisition procedures of the land plot have been initiated based on the fact that the Contractor is using the land plot because of the lack of an alternative access road to the Tunnels No. 2 and No.1.

b) Pending cases that are still not solved

47. On km 3+870 – km 3+920, the citizen whose residential house had been already acquired under the scope of the project, stopped the construction works of Pipe culvert No. 12. The citizen has an unregistered land plot adjacent to her house, where she is cultivating fish at section km 3+870 – km 3+920 (CL100). In total, she owns several basins for this purpose. The citizen claims that the construction works damaged her fish farm and the land plot. In addition, the construction of the access road to her land plot is not possible. Thus, the resident asked for the land plot acquisition. As the land plot in her use is not registered on the citizen's name, the acquiring of the plot could be delayed for some time.

48. As the acquired residential house of the resident is located adjacent to the fish basins and the citizens still reside in the house, the Engineer requested the Employer to give the mentioned case to the executive bureau. In May 2022, the execution procedures of the already acquired residential house of the citizen commenced. In May 2023, the Citizen officially registered the land plot in the Public Registry. In June 2023, based on the fact that the arrangement of the access road is impossible to the Citizen's land plot the acquisition procedures of the plot have been initiated and it's still on-going.

49. In November 2021, the nine households at Makhvilauri district claimed that their residential houses were damaged due to the blasting-drilling works at Tunnel No.2. The Contractor was instructed to examine aforementioned citizens' residential houses, also to monitor the houses, meticulously to arrange the geodetic points and crack checkers on the cracks, and to examine the vibration rate at the mentioned section during the blasting works at the tunnel. The Contractor is implementing the instructions given by the Engineer. The monitoring of the houses is still ongoing until the end of the drilling and blasting works at the tunnel No. 2. The construction works at the Tunnel No. 2 is still on-going and presumable completion date is still unknown.

50. Excavation of Tunnels No. 3 and No. 4 was completed in December 2020. Excavation of emergency exits was obstructed due to land acquisition issues, although the works have been resumed and it has been already finished. The Contractor is implementing monitoring of vibration caused by blasting works in different houses. Since October 2019, 28 complaints were received from local residents claiming that new cracks were developed in their houses due to tunnel construction activities. Out of 28 complaints, so far nine are closed after the measurements of the vibrations. The complainants were living out of the defined risk zones around 300-400m away from the tunnel construction areas and the measurements did not show any vibration during blasting. In April 2023, as per the excavation works at the Tunnels No. 3 and No. 4 were completed, the Engineer requested from the Contractor to conduct post-construction surveys.

c) Long-time pending cases that were resolved

51. On Km 1+820, the citizens, whose land plots are located adjacent to the Bridge No. 3, are complaining that the plots were damaged during the Construction Works. As per their claim the Contractor had one year lease agreement with the citizens. Although, the Contractor misused the agreement terms, and they were using the land plots more than a year. Thus, the citizens request compensation and the arrangement of the access road to the land plots. The Engineer has notified the Contractor regarding the mentioned issue in November 2022. Although, the Contractor refused all the claims, they requested the proves of the land plot usage more than a year. In December 2022, the Citizens provided evidence of the land plot use by the Contractor. After the long-term negotiations between the parties, In March 2023, the parties agreed on the compensation rate. In March 2023, the design and BoQ of the access road to the Citizens' land plots have been submitted to the Employer. In May 2023, the Employer approved the arrangement of the access road to the Citizen's land plots.

52. The embankment construction activities recommenced since 1 March 2021 at section km12+100 – km12+600. During the construction activities, two local residents' have also

complained that land bulging has occurred in their land plots. The citizen's residential house, as well the land plot of the second resident, were damaged due to the treatment of the soft soil by means of stone column installations. According to the existing situation at the place, the Employer decided to invite LEPL Levan Samkharauli National Forensics Bureau to determine the quality of the damage to the citizen's properties. The LEPL Levan Samkharauli National Forensics Bureau visited the place in May 2022, and the conclusion was submitted in August 2022. According to the conclusion the citizen's residential house is suitable for living. Although, The LEPL Levan Samkharauli National Forensics Bureau was invited for the second time to determine the damage to the trees located on the plots. In March 2023 after the receiving of Bureau conclusion the damage induced to the trees located on the land plot has been compensated.

53. At bridge No. 3, the resident was complaining regarding the damage to his house. According to his claim, it was impossible to live in the mentioned residential house. In 2020 LEPL Levan Samkharauli National Forensics Bureau visited the house, and it was determined the residential house had cosmetic damage induced by the construction works. The Employer's, the Contractor's and the Engineer's representatives had a meeting with the resident several times. After the long-term negotiations between the parties (the Contractor, the Employer, and the Citizen) the cosmetic damage induced by the construction works to the citizen's residential house had been reimbursed in November 2022. Moreover, it has been agreed between the parties that after the repairing of the house, the survey of the technical conditions of the house will be conducted, monitoring will be continued and when the construction works on the mentioned area is finished, the second expertise will be initiated in case of the need. Moreover, according to the citizens the fence encompassing the house was damaged due to the construction works as well. The LEPL Levan Samkharauli National Forensics Bureau is invited to determine the damage caused to the fence. Presumably, the expertise conclusion will be submitted till the next reporting period. In June 2023, the citizen finished the cosmetical repairing of the house and, as per the agreement, the survey of the technical conditions of the house has been conducted.

d) Pending cases with the Contractor

54. Local residents have raised some issues concerning damage to their properties caused by construction activities. These issues require the Contractor's follow-up. The Engineer has already notified and given instruction to the Contractor to solve the below mentioned cases. (See Table 4-5 - Summary of Pending Social Issues Raised by the Local Residents)

^{11th} Semi-Annual Social Monitoring Report: (January-June 2023): Batumi Bypass Road Project: MR Doc.

No.	Reference No.	Subject and Description	Follow-up	Status/Comment
NO.		AP resident adjacent to entrance portal of tunnel No. 5	Follow-up In March 2022 the Engineer, and the Contractor conducted the joint visit to the citizen's land plot.	In April 2022 the Contractor reported that they have cleaned the citizen's land plot from the construction materials. Although, the damage reimbursement for the trees has not been provided to the citizen. In May 2022 On-site inspection revealed that the land plot still has not been cleaned properly. Thus, the Engineer repeatedly instructed the Contractor. The land plot after this has been properly cleaned, the stones have been removed from the land plot. Now, the citizen
1	January 2020 January 2020 Complains that the material from the construction site slid onto his land plot. Moreover, large stones also rolled down onto the land plot. As a result, plants were damaged.	On-site inspection revealed that the land plot was damaged due to the construction works. Thus, the Engineer instructed the Contractor to clean the land plot and return it in the first condition as per the citizen's request.	In June 2022 the Engineer and the Contractor have inspected the issue repeatedly and are having discussion regarding the citizen's request.	
				In December 2022 the Contractor decided to compensate the damage to the citizen indicated in LEPL Levan Samkharauli National Forensics Bureau conclusion.
				In June 2023 the Engineer's and the Contractor's representatives conducted one more joint meeting to discuss the issue. Though, the citizen noted that he

Table 4-5 – Summary of Pending Social Issues Raised by the Local Residents

No.	Reference No.	Subject and Description	Follow-up	Status/Comment
				applied to the court. The issue has been closed.
2	September 2020	Concerning claim from citizen due to damage he received during flooding on 2 October 2020.	 By 9 October 2020 the Contractor implemented the following: Replaced old pipe with the pipe of bigger dimensions. Cleaned the riverbed. Strengthened the bank works by soil backfilling on one part of the land plot. Strengthening works of the remaining part was impossible due to soil dumped by the Contractor. The AP is requesting strengthening of the remaining section which was delayed due to no accessibility. 	The citizen claims that due to the adverse actions mentioned later the trees and land plot in his ownership has been hardly damaged. The Engineer and the Contractor monitored the place. The invitation of LEPL Levan Samkharauli National Forensics Bureau is under the discussion between the Contractor and the Employer. In December 2022, based on the repeated claim of the Citizen the Contractor installed a new pipe on the territory and cleaned the area. Though, The Citizen still requests an arrangement of LEPL Levan Samkharauli National Forensics Bureau expertise. The mentioned is under the discussion.
3	March 2021	Family adjacent to bridge No. 8 is complaining that her land plot was flooded several times due to pipes of inadequate	The Contractor reported by letter GEO/BB/946-20 dated 5 March 2020 that an additional pipe was installed, and outlets were widened. Since	In January 2022 the resident repeatedly presented the complaint regarding the inactivity of the Contractor. Based on the claim the Contractor had not held any

No.	Reference No.	Subject and Description	Follow-up	Status/Comment
		size inserted by the Contractor with the purpose of construction of access road to the Site.	then, the land plot of the complainant was not flooded again. However, due to frequent flooding prior to the remedial works, several mandarin trees have withered. The Complainant is requesting compensation for damaged trees. In March 2021 the Contractor offered AP compensation 3000 GEL. However, she refused the offered and filed another complaint. In September 2021 the Contractor invited LEPL Bureau to determine the damage induced to the citizen's land plot by the construction works. The Bureau visited the place, though they refused to examine the place for the second time. According to the Bureau they have already inspected the place based on the statement of the citizen. Although, the resident has not submitted the conclusion of the Bureau, which was arranged by them. The resident seeks for mediation between them and the Contractor, though the mediation is complicated because of the citizens attitude towards the Contractor's and the Engineers staff. The resident still complaints regarding the river flow on her land plot. She seeks for compensation and the construction of the retaining wall.	useful negotiation with the citizen. Pursuant to the Contractor's response, they had a dialogue with the citizen, though the citizen in reality had a complaint concerning the flooding of her land plot that was caused due to the heavy rains during September 2021, and not from the construction works. Also, the Contractor repeatedly asked the citizen to present the expertise bureau decision to determine the damage that was induced in February 2020 from the Construction Works. Somehow the resident refused to do so. On 30.03.2023 as per the citizen could not manage to present expertise conclusion and they decided to apply to the court. The issue has been closed.

No.	Reference No.	Subject and Description	Follow-up	Status/Comment
4	July 2021	Concerning claim from citizen about the damaged residential house induced from the construction works.	The Contractor presented the Pre- Construction Survey. The monitoring of the house is still on-going till the end of the construction work. The full completion of the works at the section of the project were planned till the end of 2022. Although, as per the Construction Works were suspended due to the Contractor's financial issues, the date can be expanded.	The monitoring of the residential house is still on-going till the completion of the project, which is expected in December 2023.
5	October 2021	The citizen claims that the drilling-blasting works at the Tunnel No. 2 damaged his residential house.	The Engineer notified a Contractor regarding the claim and provided instructions for the action. The Engineer and the Contractor jointly inspected the issue on-site in October 2021.	The monitoring of the houses is still on- going till the end of the project. The monitoring is based on the blasting charge rate. The full completion of the works at the section of the project were planned till the end of 2022. Although, as per the Construction Works were suspended due to the Contractor's financial issues, the date can be expanded. The monitoring of the residential house is still on-going till the completion of the project, which is expected in December 2023.

No.	Reference No.	Subject and Description	Follow-up	Status/Comment
6	December 2021	The citizens claim that the drilling-blasting works at the Tunnel No. 2 damaged their residential houses. Moreover, the citizen suggests that the drinking water available for their family may disappear due to the above-mentioned blasting works.	The Engineer notified the Contractor regarding the claim and provided instructions for the action. The Engineer and the Contractor jointly inspected the issue on-site in January 2022.	The monitoring of the houses is still on- going till the end of the project. The monitoring is based on the blasting charge rate. The full completion of the works at the section of the project were planned till the end of 2022. Although, as per the Construction Works were suspended due to the Contractor's financial issues, the date can be expanded. The monitoring of the residential house is still on-going till the completion of the project, which is expected in December 2023.
7	December 2021	The citizen claims that the Contractor entered her land plot without permission and caused the damage to the bamboo trees. The Citizen is also interested in whether the arrangement of the access road to her land plot is considered.	The Engineer and the Contractor jointly inspected the issue on-site in January 2022. According to the Contractor they were conducting the construction works in the scope of ROW. They presented the drawings proving the mentioned. In March 2023 the Engineer and the Contractor jointly inspected the citizen's residential house as per it is in the risk zone of the Tunnel 1. In April 2023 it has been decided that the arrangment of the pavement to the citizen's land plot will be possible via the acquired territory under the project scope.	The monitoring of the residential house is still on-going till the completion of the project, which is expected in December 2023.
8	January 2022	The resident claims that the apartment that is located in Makhinjauri is damaged due to the drilling-blasting works at the Tunnel No. 2.	The Contractor submitted that the house is outside of the risk zones. Also, they presented the vibration data in February 2022.	The monitoring of the houses is still on- going till the end of the project. The monitoring is based on the blasting charge rate. The full completion of the works at the section of the project were planned till the end of 2022. Although, as

No.	Reference No.	Subject and Description	Follow-up	Status/Comment
				per the Construction Works were suspended due to the Contractor's financial issues, the date can be expanded.
				The monitoring of the residential house is still on-going till the completion of the project, which is expected in December 2023.
9	January 2022	The resident claims that the apartment that is located in village Gantiadi is damaged due to the drilling-blasting works at the Tunnel No. 2.	The Engineer and the Contractor jointly inspected the issue on-site in February 2022.	The monitoring of the houses is still on- going till the end of the project. The monitoring is based on the blasting charge rate. The full completion of the works at the section of the project were planned till the end of 2022. Although, as per the Construction Works were suspended due to the Contractor's financial issues, the date can be expanded.
				The monitoring of the residential house is still on-going till the completion of the project, which is expected in December 2023.
		The resident claims that the Contractor is using her land plot already more than two years without her permission for transport purposes.	In February 2022 the Contractor refused the claims. Although, the Engineer provided the evidence of the land plot usage. The arrangement of access road to the citizen's land plot is possible. Thus, the negotiations about	In June 2022, the Contractor was instructed by the Employer to conduct the fruitful negotiations with the citizen regarding the compensation rate. The Contractor was instructed to value and compensate the damage to the citizen
10	February 2022Also, she requested the arrangement of the access road to the land plot and the compensation for the usage of the land plot.The project is not affecting her existing access road.	the compensation for the use of the citizen's land plot without her permission have to be conducted between the citizen and the Contractor.	accordingly. As soon the contraction works will be renewed, the case will be updated and resolved. In December 2022 the Contractor	
			In May 2022 the Contractor made a compensation offer to the citizen in a written form. The citizen verbally	submitted the final design and BoQ of the access road. After the confirmation of the design by the Employer, it has been agreed that the Contractor will

No.	Reference No.	Subject and Description	Follow-up	Status/Comment
			declined the offer. She refused to do it in a written manner.	discuss the compensation rate with the citizen.
			In March 2023 the land plot of the citizen has been acquired by the Employer. The issue has been closed.	
11	March 2022	The resident claims that the retaining wall adjacent to his house was damaged due to the construction works.	The Engineer and the Contractor inspected the situation on-site in April 2022. In May 2023 the Engineer inspected the place one more time. The instruction has been submitted to the Contractor to put the Geodetic points near the wall. The monitoring has commenced.	In March 2023 the Engineer and the Contractor jointly visited the Citizen's place. The residential house owned by the citizen falls under the risk zones of the Tunnel 1. Thus, the monitoring of the residential house and the retaining wall are still on-going till the completion of the project, which is expected in December 2023.

5 OTHER SOCIAL SAFEGUARDS COMPLIANCE ISSUES

5.1 Maintaining Core Labor Standard

55. As per the Contractor, they have engaged 223 personnel, out of which 58 (26%) are foreigners and 165 (74%) are of Georgian nationality. As for the Subcontractors, out of 212 employees, 62 (29%) are foreigners while 150 (71%) are locals.

56. Despite the Engineer's requests, the Contractor still fails to provide complete information required by the Engineer as per relevant clauses of GCC on weekly meetings, the Engineer instructs the Contractor to comply the requirements of the GCC regarding this issue. As per the monitoring, after the renewal of the construction works, the workers receive the salary in a timely manner, and they are paid for overtime working hours.

57. The Contractor has 10 hours working day (from 8 a.m. to 7 p.m.) plus alternative Sundays, which amounts to 60-70 hours per week, exceeding the requirement of Georgian Labor Code, which sets maximum 48 working hours per week. In such case, Contractor should compensate overtime-working hours with higher rate or give an employee day-off.

5.2 Child Labor in the Project Activities

58. During field monitoring period, no child labor (below the age of 18 years) was found engaged in the project works.

5.3 Forced or Compulsory Labor

59. All workers are deployed according to their eligibility and willingness. The female workers who are mostly engaged in cooking and cleaning are also deployed based on their eligibility and willingness.

5.4 Discrimination in Respect to Employment

60. During monitoring, no discrimination was identified among the workers in terms of gender, locality, nation or religion, and wages/salary.

5.5 Health and Safety and HIV/AIDS Awareness Program

61. The Contractor has arranged a medical office and employed Doctors for the treatments of the staffs/employees of the contractor.

62. The Contractor has appointed an accident prevention officer at the site, who is responsible for maintaining safety and protection against accidents. He was found available on site every day.

63. To comply with the requirements of clause 6.7 of GCC, the Contractor is conducting trainings for site staff and their families in connection to Sexually Transmitted Infections (STI) and Sexually Transmitted Diseases (STD), including HIV/AIDS on a quarterly basis. As of 30 June 2023, the Contactor conducted two trainings regarding HIV/AIDS, Hepatitis. The first training was held in March 2023 and the second training in June 2023. (See Annex 2)

64. The Contractor submitted the Protocol No.16 of First Aid and HIV training among the Contractor's personnel, following the requirements of Clause 6.7 Health and Safety of GCC with the credentials of the appointed service medical staff as Healthcare Provider.

5.6 Public Consultation and Information Awareness Activities during the reporting period

65. Public consultations are a significant part during the project implementation process. As per the LARP, consultation and participation are a process through which stakeholders influence and share control over development initiatives, and the decisions and resources that affect them. It is a two-way process where the executive agencies, policy makers, beneficiaries and AP

discuss and share their concerns in a project process. Consultation and participation have been a major principle in the planning and preparation of the detailed design of the Project.

66. Public consultation and participation are an integral part of ADB's policy which is a continuous process at conception, preparation, implementation and finally at post implementation period.

67. As the project is in the implementation phase, the Engineer frequently conducts consultations and meetings with the APs to determine and resolve the issues. As of 30 June 2022, the Engineer conducted 5 consultations with the APs by the project. The consultations were held mostly one-to-one between the residents and the representative of the Engineer and the Contractor. During the meetings were inspected the issues raised by the residents. Also, in most cases fruitful consultations have been conducted between the parties. (See Annex 3)

5.7 Status of Recruitment/Mobilization of Safeguard Team

68. CSC mobilized two Social and Resettlement Specialists positions for the project, one National (NRS) and one International (IRS), in March and October 2018 respectively. However, due to the implications for mobilization of IRS, only the NRS is currently working and assisting/supporting RDMRDI with constant monitoring on the implementation of the resettlement program and other social safeguards issues of the project. The IRS has a provision of 14 months intermittent inputs (10 months of Field Input and 4 months of Home Input) over the project implementation, while the NRS' allocation is 39.2 months of Field Input. The RDMRDI established an Environmental and Social Issue Division and Resettlement Unit at the PIU level with requisite officers and staff from beginning of the project to carry out and support the implementation of the LARP and other safeguards issues of the project during the total project implementation period.

5.8 Project Social Safeguard Performance

69. From the beginning of project implementation until the current reporting period, PIU's RU team is working. Both the PIU and CSC's social experts are conducting the required survey/investigations at the project site with necessary consultations with stakeholders, including beneficiary and affected people of the subproject, to monitor any social safeguard issues. However, until the reporting periods, all the APs have been paid their due compensation with proper resettlement and rehabilitation for the road sections already handed over to the contractor. The contractors are carrying out physical construction on those sections of the road. As of 30 June 2023 the LARP is fully implemented for 100%. CSC's Resettlement Specialist is constantly monitoring resettlement and social safeguards issues, and preparing and submitting monthly, quarterly and biannual monitoring reports to RDMRDI/PIU regularly.

70. After mobilization, the IRS with assistance of the NRS and guidance from RDMRDI/PIU prepared the first SSMR covering the period from August 2016 to June 2018. This current report is the tenth SSMR in connection with LARPs implementation and related social safeguards issues of the Batumi Bypass Road Project.

5.9 Compliance with Safeguard Covenants of Loan Agreement

71. Covenants of the loan agreement between ADB and MRDI related to resettlement and social safeguards are presented in Annex 1 below in a tabular matrix form with the status of compliances as of 30 June 2023.

6 CONCLUSIONS AND NEXT STEPS

72. The Batumi Bypass Road Project implementation is ongoing, where resettlement and safeguards compliance is an important and highly valued aspect. The LARPs implementation program started by RDMRDI in the second half of 2016. The project is complying with provisions to monitor both internally and externally the entire resettlement implementation process. In this

connection, compliance monitoring was conducted and, as of 30 June 2023, six CRs have been prepared for the completed parts of the road. The seventh CR is under ADB's review.

73. During construction activities, acquisition of additional land was required due to the redesigning of tunnel shafts and the entrance portal of tunnel No. 2 (pile system), as well as the soft soil collapse at the Tunnel No. 2 and the need for relocation of high voltage utility lines. 12 residential properties were acquired during 2020 due to adverse impacts caused by construction activities that could not be mitigated otherwise. Additionally, as per the requirements of the EIA and the LARP, 26 residential structures located within 25m from the road edge were included in LARP.

74. In addition, a cemetery owned by the family, 32 graves, were already relocated and improved based on the existing rules in June 2022. The mentioned is reflected in the CR 7 of the EMC.

75. The Project's GRM is functioning. In total, there are 215 complaints received at Level 1 and 86 complaints at level 2. Totally, from January to June 2023, 9 grievances have been submitted by the AP's. However, there is a delay in the resolution process of the complaints. This specifically relates to complaints related to the impacts from blasting activities, and it requires some time for monitoring of the vibration. Such monitoring will be ongoing until the end of the project. The monitoring is based on the blasting charge rate. The monitoring of the residential houses is on-going till the completion of the project, which is expected in December 2023.

76. This is the eleventh SSMR covering the period of 1 January – 30 June 2023 prepared for RDMRDI by the CSC's Resettlement Specialist. In addition, monthly and quarterly progress monitoring reports have been regularly produced and submitted by the NRS since mobilization.

77. In sum, it may be concluded that the RDMRDI teams are working hard to timely make payment (compensation and other additional benefits) to the APs and to mitigate grievances. The LARP implementation is finalized 100%. All the required sections are handed over to the Contractor. It was revealed from the monitoring of LARPs implementation that substantial progress in connection to LARP implementation has been made in compliance to the ADB and project policy.

78. The next step of the project is to carefully monitor the residential houses located on the top of Tunnels N. 2 and N. 1 during the drilling and blasting works, especially the houses located in the risk zones defined by the EIA. In addition, the objective is to resolve the grievances that already exist and are mentioned in previous sections of this SSMR.

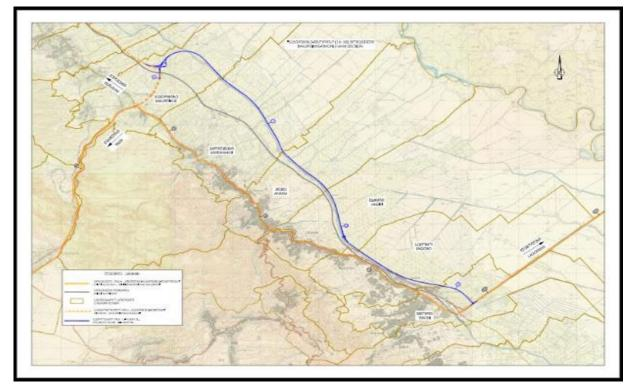
^{11th} Semi-Annual Social Monitoring Report: (January-June 2023): Batumi Bypass Road Project: MR Doc.

7 BAKURTSIKHE-TSNORI ROAD

7.1 Introduction

1. This is the third SSMR for the Bakurtsikhe – Tsnori Road sub-project covering the period of January - June 202 and prepared by the CSC for RDMRDI.

2. The RD is constructing a new road in the Tbilisi-Bakurtsikhe-Lagodekhi international road: Bakurtsikhe-Tsnori section (16 km). The project consists of building a new road bypassing the densely populated villages along the existing road. Feasibility Study for the project has been prepared by Kocks Consult GmbH in August 2018 under the WB financing. Within this Feasibility Study Kocks Consult GmbH has prepared the Resettlement Action Plan (RAP) in WB format. The RAP is approved by the WB and RD MRDI in June 2019. Subsequently, the RAP was further updated by RD MRDI in accordance with ADB's SPS 2009 and was disclosed on the ADB website in August 2019.⁵





7.2 Overview of the LARP and Associated Impacts

3. The resettlement impacts and inventory of losses have been estimated within the total width of the road corridor (13m). The road consists of the two-lane carriageway and the shoulders. The selected design elements for the cross section of the project road are as follows:

Number of lanes: 2 Lane width: 3.50 m Carriageway width: 7.00 m Width of shoulder: paved 2.50 m and 0.5 m unpaved (total 3.0 m) Total road width: 13.00 m.

⁵ https://www.adb.org/sites/default/files/project-documents/50064/50064-001-rp-en_0.pdf

4. The time-bound implementation schedule of the LARP was prepared in consultation with the RDMRDI. All activities related to LAR have been planned to ensure that compensation is paid prior to displacement and commencement of civil works construction. The most important acquisition activity, relating to the privatization process in Georgia, is the legalization of legalizable owners of the identified land parcels for acquisition. The legal status of affected land parcels in the project road in Gurjaani and Sighnagi Municipalities was identified through title search during the LAR survey and documentation work in December 2017–January 2018 and verified and updated during May–June 2019. The titled, non-titled and legalizable owners of land parcels to be acquired were identified in the survey.

5. Impacts along these road sections will entail acquisition 705,735 sq.m of land from 916 plots, including 899 private plots and 17 public land plots. The project has impact on 720 AH (1787 individuals). All of these mentioned 720 AH are losing land. Only three AH lose their buildings that are not used as residential (abandoned old houses and ancillary buildings). No physical relocation is planned under the LARP of this road section. There are no AH losing business, employment and other sources of income. No agricultural tenants or businesses will be affected. 615 AHs are deemed as severely affected AH (households losing > 10% of their income or productive land) and 28 AHs are recognized as the vulnerable AH (poor and women headed AHs).

No.	Description	Unit	Number
Land	Tenure Patterns		
1	Total of project affected land parcels	No.	916
		Sq.m.	705,735
2	Total of State-owned land parcels	No	17
		Sq.m.	45,240
3	Total of project affected private land parcels	No	899
		Sq.m.	660,495
Affeo	ted Households		
34	Total of affected households	No.	720
35	Total of affected persons	No	1787
36	Male affected	No	900
37	Females affected	No	887
38	Severely affected Households	No.	615
39	Vulnerable Households	No	28
40	Resettled households	No.	0
41	Number of AHs losing arable agricultural land parcels used for agricultural	No	717
	purposes		
42	Number of AHs losing residential land parcels attached with vacated	No.	3
	residential dwellings		
43	Number of AH losing agricultural land parcel used as sapling nursery	No	1

 Table: 7-1 Summary Impact on Land Acquisition and Resettlement

^{11th} Semi-Annual Social Monitoring Report: (January-June 2023): Batumi Bypass Road Project: MR Doc.

6. As per ADB SPS 2009, the project falls under Category A considering the significant involuntary resettlement issues. The project has no impact over indigenous people or the communities.

7.3 LARP Implementation

7. The LARP implementation commenced in January 2020 and by the end of October 2022 in total 779 land parcels have been acquired and fully cash compensated in favour of 581AHs. The cumulative results of LARP implementation is as follows: 644 land parcels (of 475 AHs) covered under CR- 1 (12.54 km in total) and 135 land parcels (of106 AHs) covered under CR - 2 (2.55 km in total).

Description	No. of CR	Segment Per CR	Start Km	End Km	Length (Km) of Segment	No. of Parcel	No. of AHs	Date of ADB Approval
Entire Bakurtsikhe- Tsnori new bypass covered under the approved LARP	N/A	N/A	0.0	16.8	16.8	916	??	Jun-2019
		Segment 1	0+000	2+350	2.35	111	75	
		Segment 2	2+600	3+000	0.40	24	18	
		Segment 3	3+050	3+640	0.59	30	23	
		Segment 4	3+900	5+800	1.90	104	72	
		Segment 5	6+300	8+250	1.95	107	68	
	CR 1	Segment 6	8+350	9+000	0.65	30	24	
Compliance		Segment 7	9+050	9+500	0.45	16	15	
Report No. 1		Segment 8	10+000	10+450	0.45	16	10	March 2022
(CR 1)		Segment 9	11+000	11+700	0.70	38	34	
		Segment 10	11+800	13+000	1.20	62	53	
		Segment 11	13+100	13+900	0.80	50	40	
		Segment 12	15+050	15+550	0.50	29	24	
		Segment 13	16+200	16+800	0.60	27	19	
Sub-total	CR 1		Segments		12.54	644	475	
Addendum to the Compliance Report No. 1 (CR 1)	CR1	The scope of affected and 111.30 GEL project with of	6 vulnerat per AH lo	ole AH eligil cated along	ole to additions of the 13 second	nal paym	ent of	July 2022
Remaining								
		Segment 14	2+350	2+500	0.15			
	CR 2	Segment 15	3+650	3+900	0.250			December 2022
		Segment 16	5+800	6+300	0.5			

Table 7-2 – Implementation Status of LARP

Description	No. of CR	Segment Per CR	Start Km	End Km	Length (Km) of Segment	No. of Parcel	No. of AHs	Date of ADB Approval
Compliance Report No. 2		Segment 17	9+000	9+050	0.05			
(CR 2)		Segment 18	9+500	9+750	0.25			
		Segment 19	9+800	9+950	0.15			
		Segment 20	10+400	10+900	0.5			
		Segment 21	11+700	11+750	0.05			
		Segment 22	14+000	14+400	0.04			
		Segment 23	15+650	15+900	0.25			
Sub-total	CR 2	10	Segment	s	2.19			
Total		23	Segment	S	14.73			
Compliance Report No. 2	CR 3			2+600				Under
(CR 3)		3	3+000	3+050				preparation, will
		3	3+640	3+650				be submitted to
		8	3+250	8+350				ADB till 15 th of
		ę	9+750	9+800				July, 2023
		ę	9+950	10+000				
		· · · ·	10+900	11+000	1.76			
			11+750	11+800				
			13+000	13+100				
			13+900	14+000				
			14+400	15+050				
			15+550	15+650				
		ŕ	15+900	16+200				

8. According to updated LAR Compensation Table, the project has impact on 916 land plots. During the redemption process of the affected land plots, the APs merged their land plots, therefore the number of the land plots decreased. Out of this number, the LARP implementation procedures have been completed fully for 892 land plots and all compensation tallies have been paid in compliance with the updated LAR Table.

Number of lands	Percentage
916 Total amount	100%
892 Acquired	97.37%
24 Not acquired (1,76 Km)	2.63%

Table 7-3 Summary land acquisition status

Current status	Number of land plots	Comments
Expropriation	4	The expropriation procedures are in process. On the one side 4 (four) of the APs agree to the project, however, the land plots are burdened with mortgages, which is why they are unable to sign the purchase agreement.
		Estimated deadlines for completion of expropriation procedures is September 2023.
Under the registration	20	N/A

Table 7-4 The status of the not acquired land plots, as of 30 June 2023

9. Currently, the land acquisition and resettlement in the project is partially completed and the Contractor has access to the sections of the construction site included in CR1 and CR2 (Table 7-1).

7.4 Grievance Redress Mechanism and Grievance Redress Status

10. A grievance mechanism was established to allow AP appealing any disagreeable decision, practice or activity arising from land or other assets compensation. APs are/were fully informed of their rights and of the procedures for addressing complaints whether verbally or in writing during consultation, survey, and time of compensation. Care was always taken to prevent grievances rather than going through a redress process. This was done through careful LAR design and implementation, by ensuring full participation and consultation with the APs, and by establishing extensive communication and coordination between the affected communities, the RDMRDI, and local governments in general.

11. The RDMRDI GRM consists of a temporary, project-specific units established at the local (municipal) level in project affected municipalities and a regular system established at RDMRDI. Local Grievance Redress Mechanism (LGRM) was established at municipal level as a project-specific instrument, which is functional only for the period of the project implementation. Grievance Redress Commission (GRC) was formed as permanently functional informal structure within the RDMRDI to ensure grievance review, resolution and record. GRC is operational since 2021. Grievance resolution is a three-stage process, including:

Stage 1: Grievance resolution at the local level and LGRM

Stage 2 – GRC review of AP's complaint

Stage 3 – Court decision

7.5 Issues Identified during Construction at Project Area

12. During ongoing road construction, the local residents reported some issues and concerns. These issues were verified through discussions with the concerned house/plot owners. For those concerns/issues found to be true, the contractor has been advised to take necessary mitigation measures for proper solution of such problems with negotiation with the concerned parties and paying compensation, as necessary. If not under the Jurisdiction of Contractor, those cases are referred to RD for timely and proper mitigation. A summary of cases is presented in tables 7-5 and 7-6 below.

13. As of 30 June 2023, a total of 29 complaints have been received, out of which 28 have been resolved. Most of the complaints received by RD are related to "Inclusion in LARP" (24).

14. In the period January to June 2023, no complaints have been received in Roads Department of Georgia.

Number of Complaints by Category on Bakurtsikhe- Tsnori	Closed	Tech.hold	Open	Total	%
Damage to Infrastructure / Assets	1	0	1	2	6,90%
Crop Compensation	1	0	0	1	3,45%
Other	0	0	0	0	0,00%
Inclusion in LARP	24	0	0	24	82,76%
Disturbance: Noise / Vibration / Dust	0	0	0	0	0,00%
Restriction or loss of access	0	0	0	0	0,00%
Recruitment / Employment	0	0	0	0	0,00%
Loss of business	0	0	0	0	0,00%
Compensation Rate	2	0	0	2	6,90%
Registration / Ownership Status	0	0	0	0	0,00%
HSE Concerns	0	0	0	0	0,00%
Road Upgrading	0	0	0	0	0,00%
Total	28	0	1	29	100,00%

Table 7-6 CSC Complaints Log up to Reporting Period

Complaint category	Open	Complaint description	Resolution	Status of actions/timline
Compensation Rate	1	The citizen complains that suggested compensation for perennials is low and requesting price revision. He also notes that the construction company damaged the irrigation pipe and demands its restoration.	Theletterwasdispatchedtothe"IRD Engineering" forfurther review.IRD investigatedtheissue and demandedtherelevantexpertiseconclusionregarding the issue.	After submitting the relevant conclusion to IRD, the issue will be closed and relevant compensation will be paid to the AP.
Inclusion in LARP	1	The citizen complains that after partially redemption of her land plot the rest part became unusable for agricultural purpouse because the irrigation channel used to irrigate the land has been canceled as a result of the construction works.	dispatched to the "IRD Engineering" for	After submitting the relevant conclusion to IRD, the issue will be closed and relevant compensation will be paid to the AP.

Complaint category	Open	Complaint description	Resolution	Status of actions/timline
Crop Compensation	1	The citizen complains that as a result infurstructural works his plants has been damaged, as he demand relevant compansation.	The letter was dispatched to the "IRD Engineering" for further review. The new irrigation channel will be arranged for the AP.	July, 2023
Damage to Infrastructure/Assets	1	The citizen complains that as a result infurstructural works his plants have been damaged, as he demand relevant compansation.		The issue was closed in 08 July, 2023.

7.6 Other Social Safeguards Compliance Issues

7.6.1 Maintaining Core Labor Standard.

15. The Contractor has the Site Clearance activities, and as per the Contractor informed, they have engaged international and national personnel during January-June 2023. Employment statistic data for June-December 2022 is presented in the table 7-7 below.

Month/ Employ		January	February	March	April	Мау	June
	Female	6	6	6	8	8	8
Local	Male	120	174	158	172	177	177
Total L	ocal (%)	126 (78.3%)	180 (82.9%)	164 (81.6%)	180 (82.2%)	185 (82.6%)	185 (81.9%)
Non-	Female	2	2	3	1	1	1
local	Male	33	35	34	38	38	40
Total (%)	Non-local	33 (21.7%)	35 (17.1%)	34 (18.4%)	38 (20.7%)	39 (17.4%)	41 (18.1%)
Total		161	217	201	219	224	226

Table 7-7 Employment Statistic Data for January-June 2023

7.6.2 Child Labor in the Project Activities

16. During field monitoring period, no child labor (below the age of 18 years) was found engaged in the project works.

7.6.3 Forced or Compulsory Labor

17. All workers are deployed according to their eligibility and willingness. The female workers who are mostly engaged in cleaning and translating are also deployed based on their eligibility and willingness.

7.6.4 Discrimination in Respect to Employment

18. During monitoring, no discrimination was identified among the workers in terms of gender, locality, nation or religion, wages/salary.

7.6.5 Health and Safety and HIV/AIDS Awareness Program

19. The Contractor has arranged a medical office and employed Doctors for the treatments of the staffs/employees of the contractor. The Contractor has appointed an accident prevention officer at the Site, who is responsible for maintaining safety and protection against accidents.



20. To comply with the requirements of clause 6.7 of GCC, the Contractor should conduct trainings for Site staff and labor and their families in connection to Sexually Transmitted Infections (STI) and Sexually Transmitted Diseases (STD) including HIV/AIDS on a quarterly basis. However, due COVID19 situation the trainings are not conducted on regular basis. The trainings were not conducted during the reporting period.

21. There is no case of Contractor's or their Subcontractor's personnel infected with SARS-CoV-2 virus. The Engineer did not have any COVID-19 cases during the reporting period.

7.7 Public Consultation and Information Awareness Activities during the reporting period

22. Public consultations are a significant part during the project implementation process. As per the LARP, consultation and participation are a process through which stakeholders influence and share control over development initiatives, and the decisions and resources that affect them. It is a two-way process where the executing agencies, policy makers, beneficiaries and AP

discuss and share their concerns in a project process. Consultation and participation have been a major principle in the planning and preparation of the detailed design of the Project. Public consultation and participation are an integral part of ADB's policy which is a continuous process at conception, preparation, implementation and finally at post implementation period.

23. The small group meetings and consultations were conducted during the reporting period. The issues which were discussed during the meetings were mostly related to the lack of the irrigation system and accesses to the private agricultural land plots caused by construction works, which caused the dissatisfaction of the local population. The RD, CRBC, Georgian Amelioration representatives and the representatives of the local municipalities met the project-affected population, where the main challenges, related to the watering of the agricultural land plots were discussed. CRBC was instructed to arrange temporary connections to the main irrigation channels. RD created "WhatsApp" group to ensure the on-time information sharing on the problematic locations, working progress and etc. In group are involved: RD, IRD, CRBC, Georgian Amelioration and the representatives of local municipalities. For now, all locals are provided with temporary access to the irrigation system and the land plots.

24. As a result of heavy rain, one of the road sections in village Sakobo was washed away, the challenge was investigated by CRBC and the representative of Sighnaghi Municipality Mayor. On 21 of June, the contractor cleared the road section and movement was restored.



Photo of the meeting held on 21th of June 2023

25. The individual meetings and consultations with complainants took place during the reporting period. All social cases related to the project implementation are investigated on place with involvement of representatives of the Construction Contractor Company and the Construction Supervision Engineer. All complaints are discussed on place and timely addressed. The pictures of some of the meetings are provided below ad an Annex 4.

7.8 Focus Group Discussions conducted by the External Monitoring consultant

26. During the preparation of the compliance report N2 (CR 2) the EMC conducted six (6) meetings (During November 24⁶) with the project affected people covered under CR 2. These meetings were carried out in the format of Focus Group Discussions to analyse overall satisfaction of APs during the LARP implementation. The outcomes of FGDs were examined by RD/CSC to be informed of overall perspeption and any concerns/issues raised by residents for further elaboration and improvement of consultation processes as needed.

27. Overall, the attitude of APs to the proposed bypass road project is positive. Overall approach of the local population of villages Kardanakhi, Vakiri, Anaga, Sakobo and Tsnori is fully

⁶ https://www.adb.org/sites/default/files/project-documents/50064/50064-001-smr-en_16.pdf

supportive as they believe new bypass road is of vital importance for their communities troubled with heavy loaded trailers regularly carrying cargo towards Lagodekhi Border post to Azerbaijan will be diverted to the new bypass road. Besides, they believe the new bypass will dramatically reduce road accidents causing casualties especially of elderly and youth, and negative impact to residential structures damaged by vibration.

7.9 Status of Recruitment/Mobilization of Safeguard Team

28. CSC mobilized one International Social/Environmental Specialist in May 2022 respectively. Only the IRS (Provision of 6 months inputs) is currently working and assisting/supporting RDMRDI with constant monitoring - Review of incoming correspondence, preparing the replies, reports, completion of the SAEMR and the SASMR, organizing and holding Training Program for the CSC Team.

29. The national Social Resettlement Specialist (NRS) is mobilized part time, since Oct 17, 2022.

30. The RDMRDI established an Environmental and Social Issue Division and Resettlement Unit at the PIU level with requisite officers and staff from beginning of the project to carry out and support the implementation of the LARP and other safeguards issues of the project during the total project implementation period.

7.10 Conclusions and Next Steps

31. The Bakurtsikhe-Tsnori Road Project implementation is ongoing, where resettlement and safeguards compliance is an important and highly valued aspect. The LARP implementation program started by RDMRDI in the second half of 2020. The project is complying with provisions to monitor both internally and externally the entire resettlement implementation process. In this connection, compliance monitoring was conducted and, as of 31 December 2022, two CRs and one Addendum to the CR1 have been prepared for the completed parts of the road.

32. In sum, it may be concluded that the RDMRDI teams are working hard to timely make payment (compensation and other additional benefits) to the APs and to mitigate grievances. The LARP implementation is partially finalized for 95.19%. Only a small portion of remaining road alignment is still under implementation (4.81%, 44-land plot). It is expected that implementation of this portion will be completed in the next reporting period (June 2023). Once implementation is completed, EMC will conduct compliance monitoring activities and submit the relevant CR.

8 POTI BRIDGE AND ACCESS ROADS

8.1 Introduction

33. This is the forth SSMR for the Poti Bridge and Access Roads subproject covering the period of January-June 2023 prepared by the CSC for submission to ADB.

34. The RDMRDI of Georgia approached ADB proposing to construct a new bridge crossing the Rioni River in Poti, Western Georgia. The project consists of constructing a new section of road approximately 2.5 km in length including the bridge which will be some 500 m in crossing the Rioni River. The executing agency for the project is MRDI and the Implementing Agency is MRDI's RD. RD is the Employer for the civil works contracts.

35. The initial RAP for this project was prepared in November of 2017 by the RD MRDI Consultants (Gamma Consulting) under the EIB financing. Further development of the project under the ADB financing required review of this RAP and its update in ADB format (March 2019) compliant with SPS 2009. An international social safeguards (resettlement) specialist was engaged to carry out due diligence on the new project bridge and road section, and to assist RDMRDI in finalizing the LARP for Poti Bridge project based on detailed design and in accordance with ADB's SPS 2009. The final LARP was approved and disclosed on ADB website in August 2019.⁷

36. On April 2022 the Contractor submitted the initial drawings (Annex 5) by the new design of the access roads and junctions, concerning the access to the railway in the Nikora area for the future use of the Georgian Railway LLC. Based on the Engineer's surveying measurements, it was found that during the construction of this section of the road it is necessary to go beyond the approved territory for the construction of the main bridge with an additional, approximately 2.650. The access road starts at the chainage PK0+50.0. The Contractor has not submitted the final drawings and estimated cost for the new design of the access roads and junctions.



Figure 8-1 Project Location Map

8.2 Overview of the LARP and Associated Impacts

37. A census of 100% of the AHs available on site was conducted to enumerate the APs.

⁷ https://www.adb.org/sites/default/files/project-documents/50064/50064-001-rp-en_1.pdf

These Surveys for initial project were started on 18 October 2017 and was terminated on 28 November 2017. A sample socio-economic survey was included in the project area covering 8 households which is approximately 61.5% of the total AHs covered in census. The objective of the socio-economic survey was to gather general information on socioeconomic condition of the affected people.

38. The time bound implementation schedule of the LARP was prepared in consultation with the RDMRDI. All activities related to LARP have been planned to ensure that compensation is paid prior to displacement and commencement of civil works construction. The most important acquisition activity, relating to the privatization process in Georgia, is the legalization of legalizable owners of the identified land parcels for acquisition. The legal status of affected land parcels in the project road in Khobi Municipality was identified through title search during the LAR survey and documentation work in October-November 2017. The titled, non-titled and legalizable owners of land parcels to be acquired were identified in the survey.

Table 8.1 Impact along the road

30 land plots 33 647 sq.m								
	Private 14							
Public 16	Arable – 7 (5,082 sq.m)	Residential - 4 (7,097	non-agricultural - 3					
		sq.m)	(3,488 sqm)					

Table 8-1 Type of Land Use and Land Groups by Compensation Rates

Categories by Land Use and Costs	Plots No.	Area (sqm)	AHs
Compensable land	NO.	(sqiii)	
Type 1. Agricultural (arable) land. (29.70 GEL/sqm) located between the central road and railway line. The land plots of official agricultural/arable status	7	5,082	7*AHs
according to NAPR registration			
Type 2. Agricultural (residential) land (29.70 GEL/sqm) located between the central road and railway line. The land plots of official agricultural/residential status according to NAPR registration (in rural areas most of residential land plots have official status of agricultural/residential)	4	7,097	4*AHs
Type 3. Nonagricultural land (38.25 GEL/sqm)) located in close proximity to the central road.	3	3,488	2 AHs and 1 company
Subtotal Compensable	14	15,667	12*AHs and 1 company
Non-Compensable land			· · ·
Type 4 State Owned, Used by Private Users – Non Legalizable	0	0	0
Categories by Land Use and Costs	Plots No.	Area (sqm)	AHs
Type 5 State Owned Not Used by Private Users	16	18226	0
Subtotal Non-compensable	16	18226	0
TOTAL	30	33647	12*AHs and 1 company

39. Given these impacts and, as per ADB SPS 2009, this subproject is classified as "B" for involuntary resettlement. The project has no impact over indigenous people or the communities.

8.3 LARP Implementation

40. The LARP implementation started in August 2020. The sectional approach has been exercised to carry out land acquisition and compensation of APs segment by segment. Currently, the land acquisition and resettlement in the project is partially completed at 93.3%. The compliance report (CR 1), approved in March 2022 covers three (3) project affected land parcels located along the main road ROW starting at km 0.00 and ending at km 2.500 plus short (km 0.000 - km 0.452) section of access road free from any encroachers and land users. CR2 for the eleven (11) land plots was cleared by ADB in June 2023.

Project title: Lot 2 – Stage 1: Poti – Grigoleti Bridge	No of CR	Segment Per CR	Start km	End km	Length (km) of Segment	No of Parcel	No of AH	Date of ADB approval
over Rioni and Access Roads	n/a		0.000	2.500	2.500	15	13	July 2019
Compliance report		Segment 1	0.000	2.500	2.500	1	1	
Compliance report No 1	CR 1	Segment 2 (access road)	km 0.000		0.452	2	1	March 2022
Sub-total	CR 1	2 Segments			2.952 km	3	2	
Remaining								
Compliance Report No 2	CR 2	Segment 3 (access road)	0.452	1.000	0. 548	11	11	June 2023
Sub-total	CR 2	1 Segment		0. 548 km	11	11		
Total		3 Segments		3.500 km	15	13		

Table 8-2 Implementation Status of LARP

41. Out of total fifteen (15) private land parcels, twelve (12) are acquired and two (2) are registered under the state ownership. Only one (1) land plot is left for acquisition. Negotiations with the land plot owner are ongoing. The tentative timeline of completion is November 2023. If negotiations are not successful, the expropriation process will be initiated.

Table 8-3 Summary	/ land acc	quisition	status
-------------------	------------	-----------	--------

Number of land plots	Percentage
15 Total	100%
14 Acquired	93.3%
1 Not acquired	6.7%

42. Currently, the Contractor has access to the following sections of the construction site covered under CR1:

✓ March 2022 Km 0.000 - Km 2.500 and Km 0.000 - Km 0.452 (portion of access road)

✓ June 2023 Km 0.452 - Km 0.880 (second portion of 1 km long access road)

8.4 Grievance Redress Mechanism and Grievance Redress Status

43. A grievance mechanism was established to allow APs appealing any disagreeable decision, practice or activity arising from land or other assets compensation. APs were/are fully informed of their rights and of the procedures for addressing complaints whether verbally or in writing during consultation, survey, and time of compensation. Care was/is always taken to prevent grievances rather than going through a redress process. This was done through careful LAR design and implementation, by ensuring full participation and consultation with the APs, and

by establishing extensive communication and coordination between the affected communities, the RDMRDI, and local governments in general.

44. The RDMRDI GRM consists of temporary, project-specific units established at the local (municipal) level in project-affected municipalities and regular system established at RDMRDI. Local Grievance Redress Mechanism (LGRM) was established at municipal level as a project-specific instrument, which is functional only for the period of the project implementation. Grievance Redress Commission (GRC) was formed as permanently functional informal structure within the RDMRDI to ensure grievance review, resolution and record. GRC is operational since 2012.

Stage 1: grievance resolution at the local level and LGRM

Stage 2 – GRC review of AP's complaint

Stage 3 – Court decision

45. As of 30 June 2023, no complaints from APs have been recorded.

8.5 Other Social Safeguards Compliance Issues

8.5.1 Maintaining Core Labor Standard.

46. The Contractor has the Site Clearance activities, and as per the Contractor informed, they have engaged average 36 personnel during the reporting period. The workers are only with Georgian nationalities.

Month	Personnel
January	36
February	38
March	36
April	34
Мау	34
June	34

8.5.2 Child Labor in the Project Activities

47. During field monitoring period, no child labor (below the age of 18 years) was found engaged in the project works.

8.5.3 Forced or Compulsory Labor

48. All workers are deployed according to their eligibility and willingness.

8.5.4 Discrimination in Respect to Employment

49. During monitoring, no discrimination was identified among the workers in terms of gender, locality, nation or religion, wages/salary.

8.5.5 Health and Safety and HIV/AIDS Awareness Program

50. The Contractor has arranged a medical office and employed Doctors for the treatments of the staffs/employees of the contractor. The Contractor has appointed an accident prevention officer at the Site, who is responsible for maintaining safety and protection against accidents. He is available on site every day. The Contractor has instructed include an alleviation programmer for Site staff and labor and their families in connection to Sexually Transmitted Infections (STI)

and Sexually Transmitted Diseases (STD) including HIV/AIDS. There were no registered COVID-19 cases during the reporting period.

8.6 Public Consultation and Information Awareness Activities during the reporting period

51. Public consultations are the significant part during the project implementation process. As per the LARP, consultation and participation is a process through which stakeholders influence and share control over development initiatives, and the decisions and resources that affect them. It is a two-way process where the executing agencies, policy makers, beneficiaries and AP discuss and share their concerns in a project process. Consultation and participation have been a major principle in the planning and preparation of the detailed design of the Project.

52. Public consultation and participation are an integral part of ADB's policy which is a continuous process at conception, preparation, implementation and finally at post implementation period.

53. There were no public consultations conducted during the reporting period. CSC have mobilized National Social and Resettlement Specialist part-time in the first half of 2022.

54. The RDMRDI established an Environmental and Social Issue Division and Resettlement Unit at the PIU level with requisite officers and staff from beginning of the project to carry out and support the implementation of the LARP and other safeguards issues of the project during the total project implementation period.

9 Conclusions and Next Steps

55. The Poti Bridge and Access Roads subproject implementation is ongoing, where resettlement and safeguards compliance is an important and highly valued aspect. The LARP implementation program started by RDMRDI in the first half of 2022. The project is complying with provisions to monitor both internally and externally the entire resettlement implementation process. In this connection, compliance monitoring was conducted and, as of 30 June 2023, two CRs have been prepared and accepted for the completed parts of the road. On April 2022 the Contractor submitted the initial drawings by the new design of the access roads and junctions, concerning the access to the railway in the Nikora area for the future use of the Georgian Railway LLC. Based on the Engineer's surveying measurements, it was found that during the construction of this section of the road it is necessary to go beyond the approved territory for the construction of the main bridge with an additional, approximately 2.650. The access road starts at the chainage PK0+50.0. The final drawings and estimated cost for the new design of the access roads and junctions will be submitted by the end of December 2023.

56. In sum, it may be concluded that the RDMRDI teams are working hard to timely make payment (compensation and other additional benefits) to the AP. The LARP implementation is mostly finalized at 93.3%. Only a small portion of remaining road alignment is still under implementation (6.7%, 1-land plot). It is expected that implementation of this portion will be completed in the next reporting period (December 2023). Once implementation is completed, EMC will conduct compliance monitoring activities and submit the relevant CR.

ANNEX 1 – Status of Resettlement and Social Safeguard Issues Related to Loan Covenants as of 30 June 2023

Covenant	Safeguard Applicability	Status of Compliance
Implementation Arrangements: The Borrower, RDMRDI, the IA shall ensure that the Project is implemented in accordance with the detailed arrangements set forth in the PAM and agreement between the parties. Any changes to the PAM shall become effective only after approval of such change by the Borrower and ADB. In the event of discrepancy between the PAM and the Loan Agreement, the provisions of this Loan Agreement shall prevail.	Loan Agreement between RDMRDI and ADB	Complied with.
Resettlement: The Borrower, through RDMRDI, shall ensure that all land all RoWs required for the Project are made available to the Works contract and all land acquisition and resettlement activities are implemented in compliance with a) all applicable laws and regulations of the Borrower related to Land acquisition and involuntary resettlement. b) the Involuntary Resettlement Safeguards. c) all measures and requirements set forth in RPs, and any corrective or preventive actions set forth in a Safeguards Monitoring Report.	ADB Loan Agreement	 In BB Project -two LARPs were prepared and updated by RDMRDI in compliance with the ADB and Government of Georgia policy following detailed design and were approved by ADB. LARP for section 1 was approved in August 2016 by ADB LARP for section 2 was approved in December 2016 by ADB Addendum to LARP for section 1 and section 2 was approved in September 2017 by ADB In Bakurtsikhe -Tsnori Project LARP was prepared by RDMRDI in compliance with the ADB and Government of Georgia policy following detailed design and were approved in June, 2019 by ADB. In Poti Bridge and Access Road Project LARP was prepared by RDMRDI in compliance with the ADB and Government of Georgia policy following detailed design and were approved in June, 2019 by ADB.
Without limiting the application of the Involuntary Resettlement Safeguards or the RPs, the Borrower, through	ADB Loan Agreement	LARPs were prepared and approved by ADB prior to civil works contract. Moreover, during implementation, additional social safeguard issues

Covenant	Safeguard Applicability	Status of Compliance
 RD shall ensure that no physical or economic displacement takes place in connection with the Project until: a. compensation and other entitlements have been provided to affected people in accordance with relevant RP, and b. a comprehensive income and livelihood restoration program has been established in accordance with the relevant RP. 		requiring land acquisition and resettlements were reviewed and verified by RDMRI's relevant team for design completed/ implementation ready LARPs (BB,Bakurtsikhe-Tsnori and Poti Bridge and Access Road) and a LARP addendum (BB Project) was prepared. Accordingly, a detailed review of impacts was conducted through surveys, investigations, measurements of affected disputed properties with the full satisfaction of APs. Subsequently LARPs (BB,Bakurtsikhe-Tsnori and Poti Bridge and Access Road) and Addendum (BB Project) have been implemented.
The Borrower, through RD, shall ensure that in respect of each discrete portion of the Batumi bypass road, all land acquisition and resettlement activities, including and actions set out in the relevant RP, are completed and certified as such by the EMC, before any construction commences on such portion and before any notice to proceed is issued for such portion under the relevant Works Contract. For the avoidance of doubt the term "portion" as used in this paragraph means any portion of the Batumi bypass road, including any portion of the 7 kilometer section of such road or the 6.7 kilometer section of such road, each of which section is covered by an RP and construction may commence on such portion provided that all land acquisition and resettlement activities for such portion have been completed and certified as described in this paragraph.	ADB Loan Agreement	 After completion of Batumi Bypass LARP implementation, including addendum, for partial road sections with completion of compensation payment to APs, LARPs' Implementation Compliance Monitoring was done by an EMC conducting required surveys. They prepared six Compliance Reports (CRs) for the road sections. These CRs endorsed by MRDI & subsequently, approved by ADB. The seventh CR for the additional impact of the BB Road Project is under review of ADB. After completion of Bakurtsikhe-Tsnori LARP implementation, for partial road sections with completion of compensation payment to APs, LARPs' Implementation Compliance Monitoring was done by an EMC conducting required surveys. They prepared two Compliance Monitoring was done by an EMC conducting required surveys. They prepared two Compliance Reports (CRs) and 1 addendum to the CR for the road sections. These CRs endorsed by MRDI & subsequently, approved by ADB. The CR3 for the remaining land plots will be submitted to ADB till the end of July 2023. After completion of Poti Bridge LARP implementation, for partial road sections with completion of compensation payment to APs, later completion of Poti Bridge LARP implementation, for partial road sections with completion of compensation payment to APs, later completion of Poti Bridge LARP implementation, for partial road sections with completion of compensation payment to APs, later completion of Poti Bridge LARP implementation, for partial road sections with completion of compensation payment to APs, later completion of payment to APs, later completion of Poti Bridge LARP implementation, for partial road sections with completion of compensation payment to APs, later completion of payment to APs, later completion of payment to APs, later completion payment to APs, lat

^{11th} Semi-Annual Social Monitoring Report: (January-June 2023): Batumi Bypass Road Project: MR Doc.

Covenant	Safeguard Applicability	Status of Compliance
		LARPs' Implementation Compliance Monitoring was done by an EMC conducting required surveys. They prepared two Compliance Reports (CRs) for the road sections. CR1 and CR2 endorsed by MRDI & subsequently, approved by ADB.
The Borrower, through RD, shall ensure that the Project does not have any indigenous peoples impact within the meaning of Safeguard Policy Statement. In the event the Project does = have any such impact, the Borrower, through RD, shall take all steps required to ensure that the Project complies with the applicable laws and regulations of the Borrower and with the Safeguard Policy Statement.	ADB Loan Agreement	No Indigenous People are identified in the Projects (Batumi Bypass, Bakurtsikhe-Tsnori and Poti Bridge).
 Safeguards – related provisions in Bidding documents and Works contracts: The Borrower, through RD, shall ensure that all bidding documents and contracts for Works contain provisions that requires the Contractor to: comply with the measures relevant to the Contractor set forth in the EIA, the EMP and the RPs (to the extent they concern impacts on affected people during construction), and any corrective or preventative actions set forth in a Safeguards Monitoring Report; make available a budget for all such environmental and social measures; provide the Borrower with a written notice of any unanticipated environmental and resettlement risks or impacts that arise during construction, implementation or operation of the Project that were not considered in the EIA, the EMP and the RPs; adequately record the condition of roads, agricultural land and other infrastructure 	ADB Loan Agreement	Complied with.

Covenant	Safeguard Applicability	Status of Compliance
 prior to starting to transport materials and construction; and Reinstate the pathways, other local infrastructure and agricultural land to at least their pre-Project condition upon the completion of construction. 		
 Safeguards Monitoring and Reporting The Borrower, through RD, shall do the following: a. submit semi-annual Safeguards Monitoring Reports to ADB during the construction of the Project and until its completion, and, thereafter, submit annual reports to ADB during its operation, and disclose the relevant information from such reports to affected persons promptly upon their submission. b. If any unanticipated environmental and/or social risks and impacts arise during the construction, implementation or operation of the Project that were not considered in the EIA, the EMP and the RPs, promptly inform ADB of the occurrence of such risks or impacts, with detailed description of the event and proposed corrective action plan; c. Report any actual or potential breach of compliance with the measures and requirements set forth in the EMP or any RP promptly after becoming aware of the breach. 	ADB Loan Agreement	 a) All semi-annual Safeguards monitoring reports are timely submitted and published on ADB web page (BB, Bakurtsikhe-Tsnori and Poti Bridge and Access Road); b) If any unanticipated social risks and impacts arise during the construction, implementation or operation of the Projects ((BB,Bakurtsikhe-Tsnori and Poti Bridge and Access Road) that were not considered in the EIA, the EMP and the RPs, RD shall inform immediately ADB of the occurrence of such risks or impacts, with detailed description of the event and proposed corrective action plan; c) RD will report ADB any actual or potential breach of compliance with the measures and requirements set forth in the EMP or any RP promptly after becoming aware of the breach.
Labor StandardsThe Borrower, through RD, shall ensure that the core labor standards and the Borrower's applicable laws and regulations are complied with during Project implantation. The Borrower, through RD, shall include specific provisions in the Bidding documents and contracts financed by ADB under the Project requiring that the contractors, among other things:•comply with the Borrower's applicable labor law and regulations and incorporate	ADB Loan Agreement	Labor Standards listed below is supervised and controlled by the Engineer. The information is provided via monthly and SSM reports (Please see relevant chapter).

^{11th} Semi-Annual Social Monitoring Report: (January-June 2023): Batumi Bypass Road Project: MR Doc.


Covenant	Safeguard Applicability	Status of Compliance
 applicable workplace occupational safety norms; do not use child labor; do not discriminate workers in respect of employment and occupation; do not use forced labor; allow freedom of association and effectively recognize the right to collective bargaining; and disseminate, or engage appropriate service providers to disseminate information of the risks of sexually transmitted diseases, including HIV/AIDS, to the employees of contractors engaged under the Project and to members of local communities surrounding the Project area, particularly women. 		




ANNEX 2 – AIDS, Hepatitis & Covid-19 Training (Batumi Bypass Road Project)



ANNEX 3 – Public Consultations and Meetings (BB Project)



Annex 4 – The Photos of the Meeting – Bakurtsikhe-Tsnori Road Project



Annex 5 – Drawing by the new design of the Poti Bridge and access roads